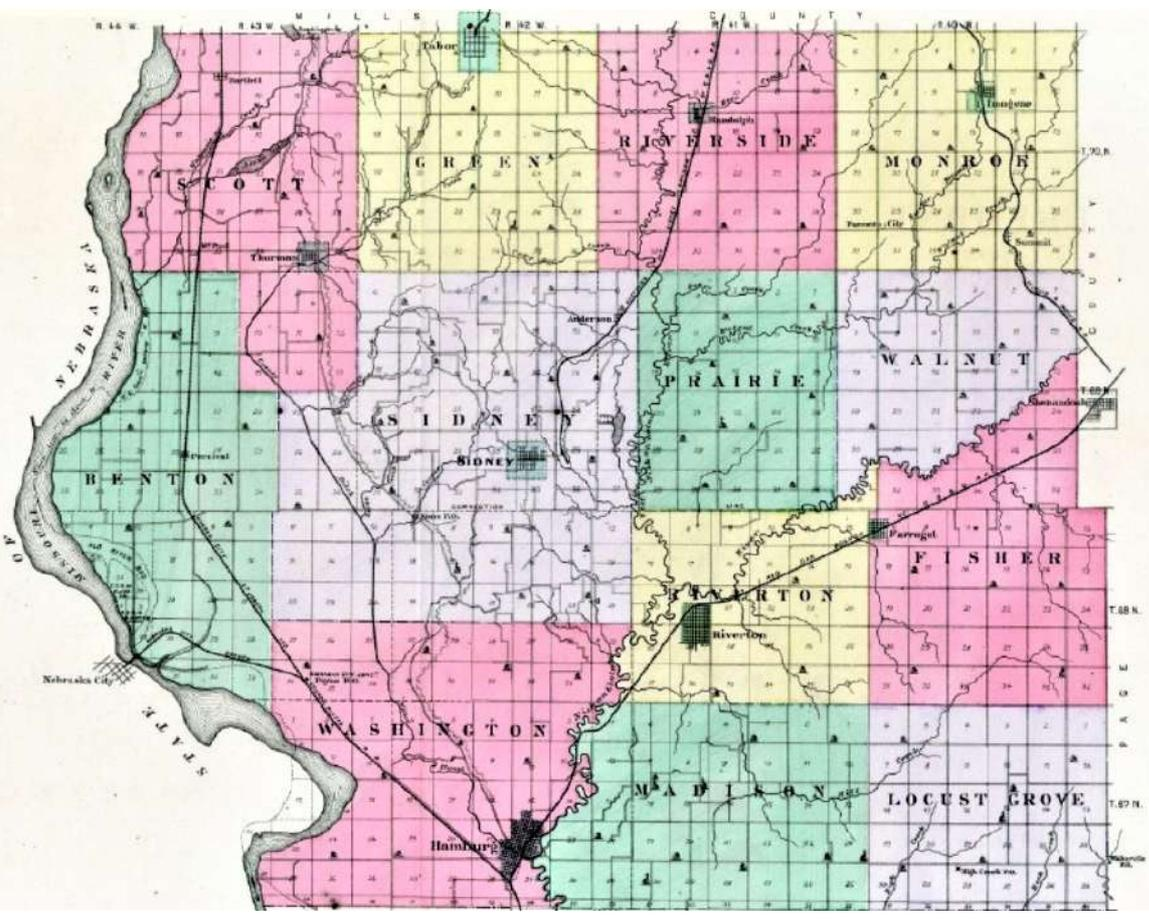
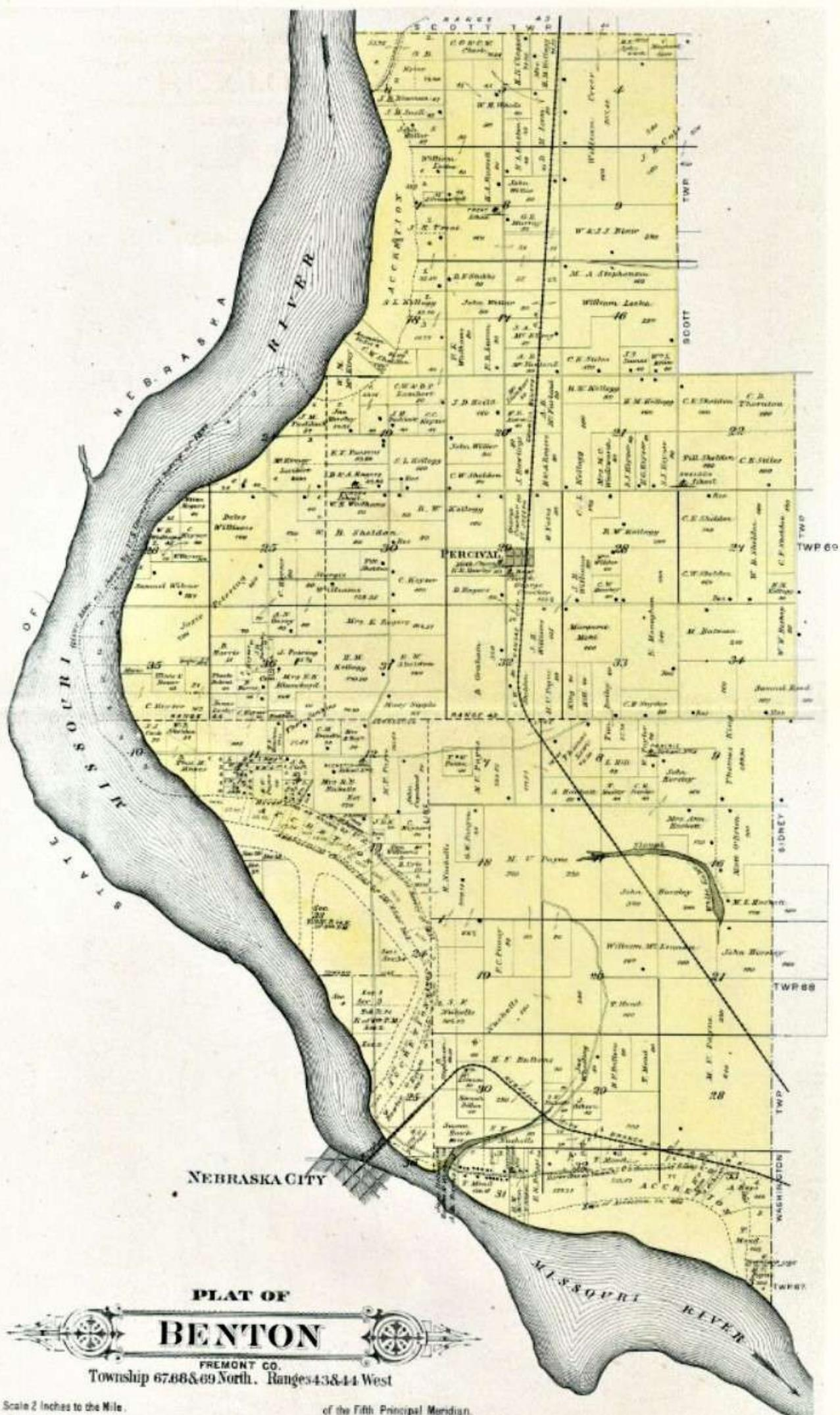


OUTLINE MAP
OF
FREMONT
COUNTY
IOWA.



EXPLANATION

- Section line
- Range line or lot line
- Highway road
- Railroad
- Conds. & Springs
- Rivers & Flat Rivers
- Churches
- School Houses
- Additional details, covered by survey party conducted by a June, 1877



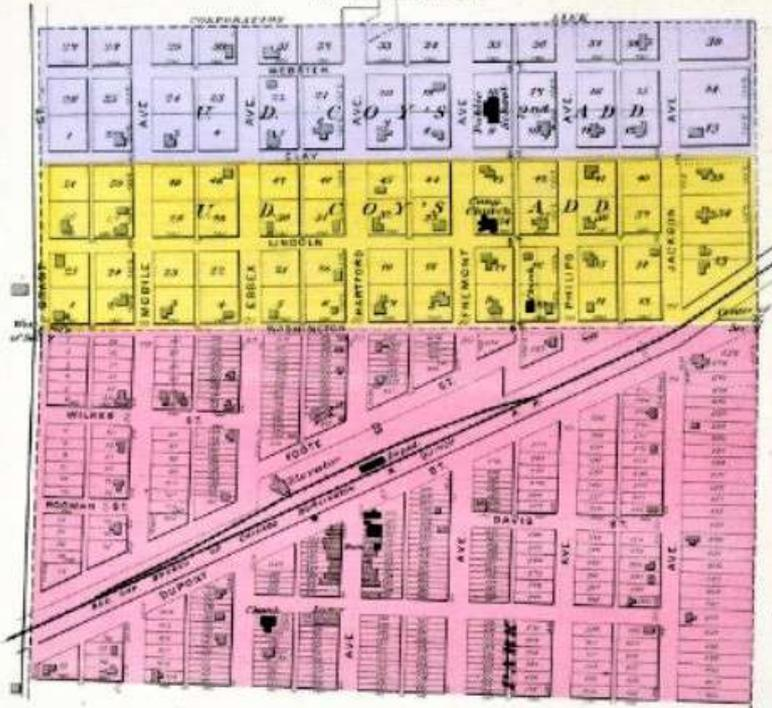
PLAT OF
BENTON
 FREMONT CO.
 Township 67.68 & 69 North. Ranges 43 & 44 West

Scale 2 Inches to the Mile.

of the Fifth Principal Meridian.

FARRAGUT

Scale attached to one inch



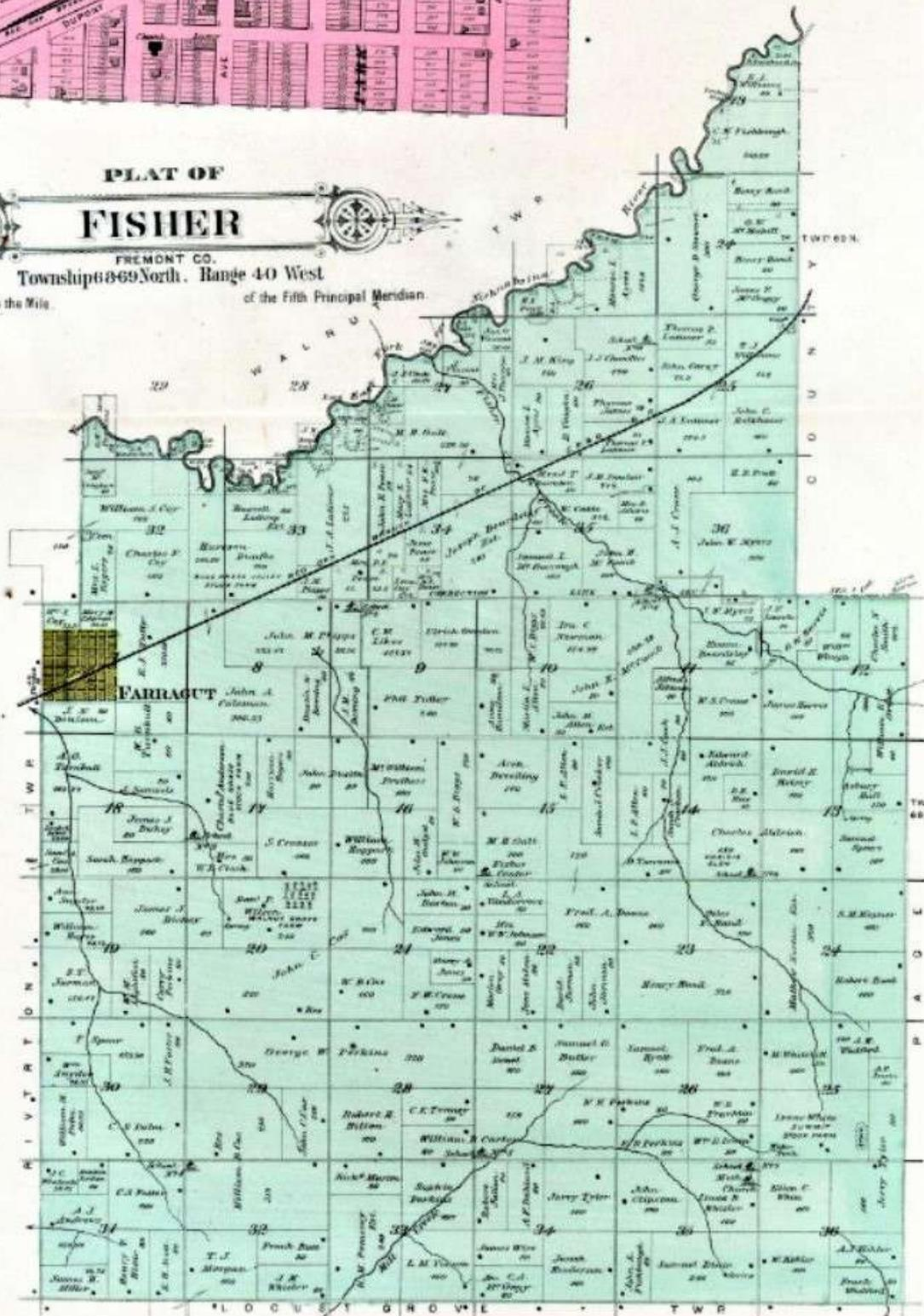
PLAT OF

FISHER

FREMONT CO.
Township 68-69 North, Range 40 West

Scale 2 inches to the Mile

of the Fifth Principal Meridian.



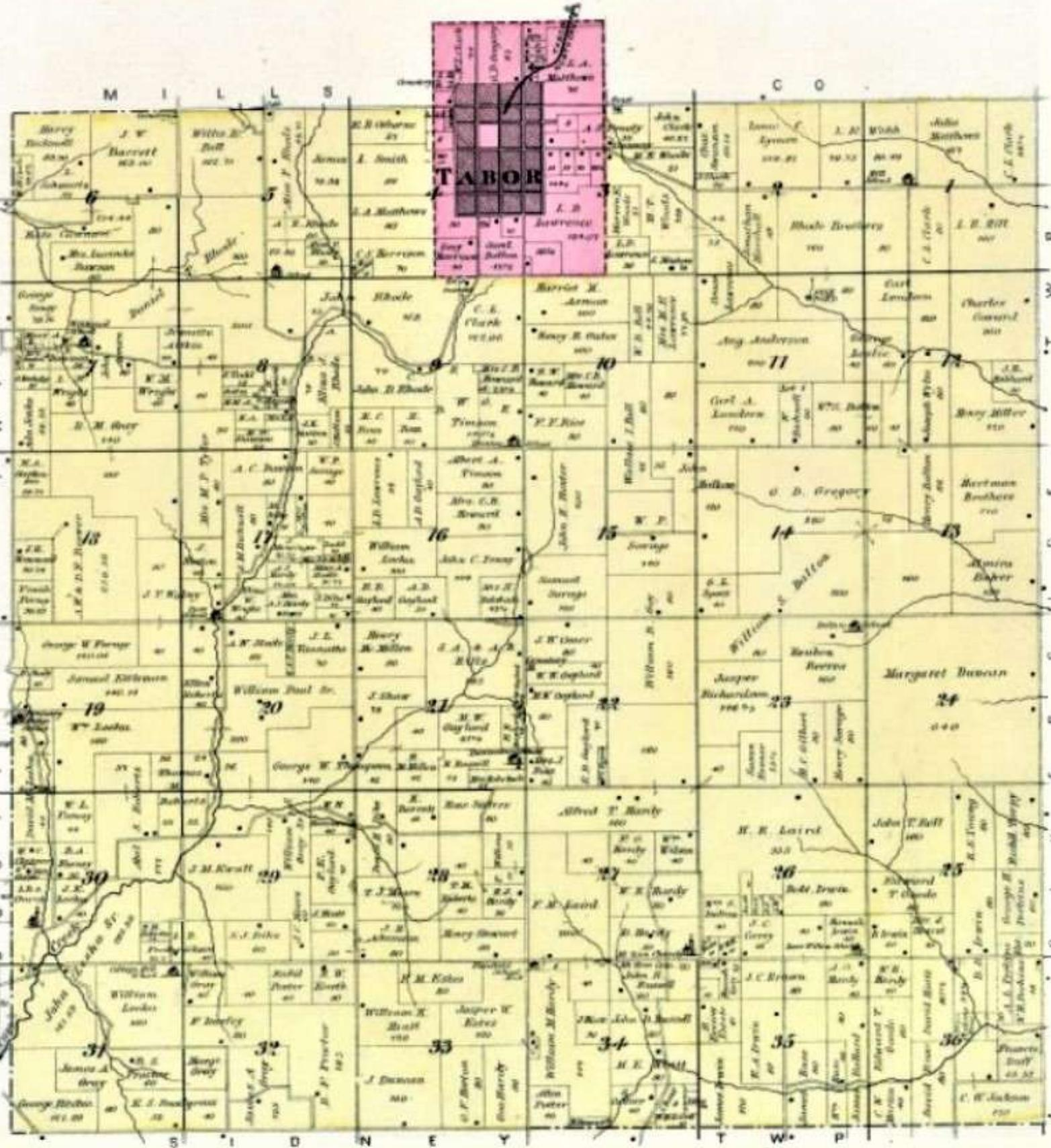
PLAT OF GREEN

FREMONT CO.

Township 70 North, Range 42 West

of the Fifth Principal Meridian.

Scale 2 inches to the Mile.





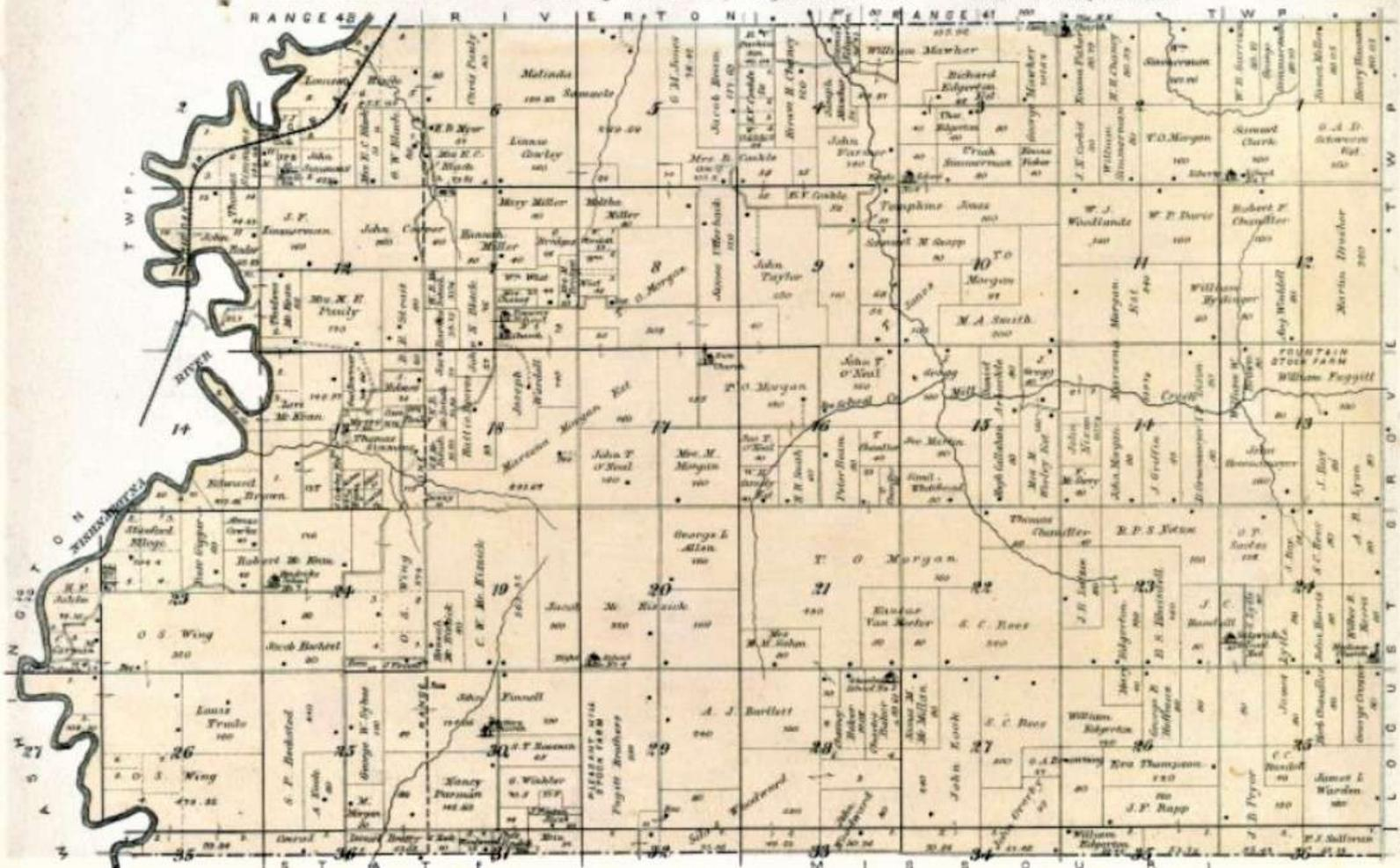
CITY OF
HAMBURG

Scale 300 feet to 1 Inch

PLAT OF MADISON

FREMONT CO.
Township 67 North, Ranges 41 & 42 West of the Fifth Principal Meridian.

Scale 2 Inches to the Mile.



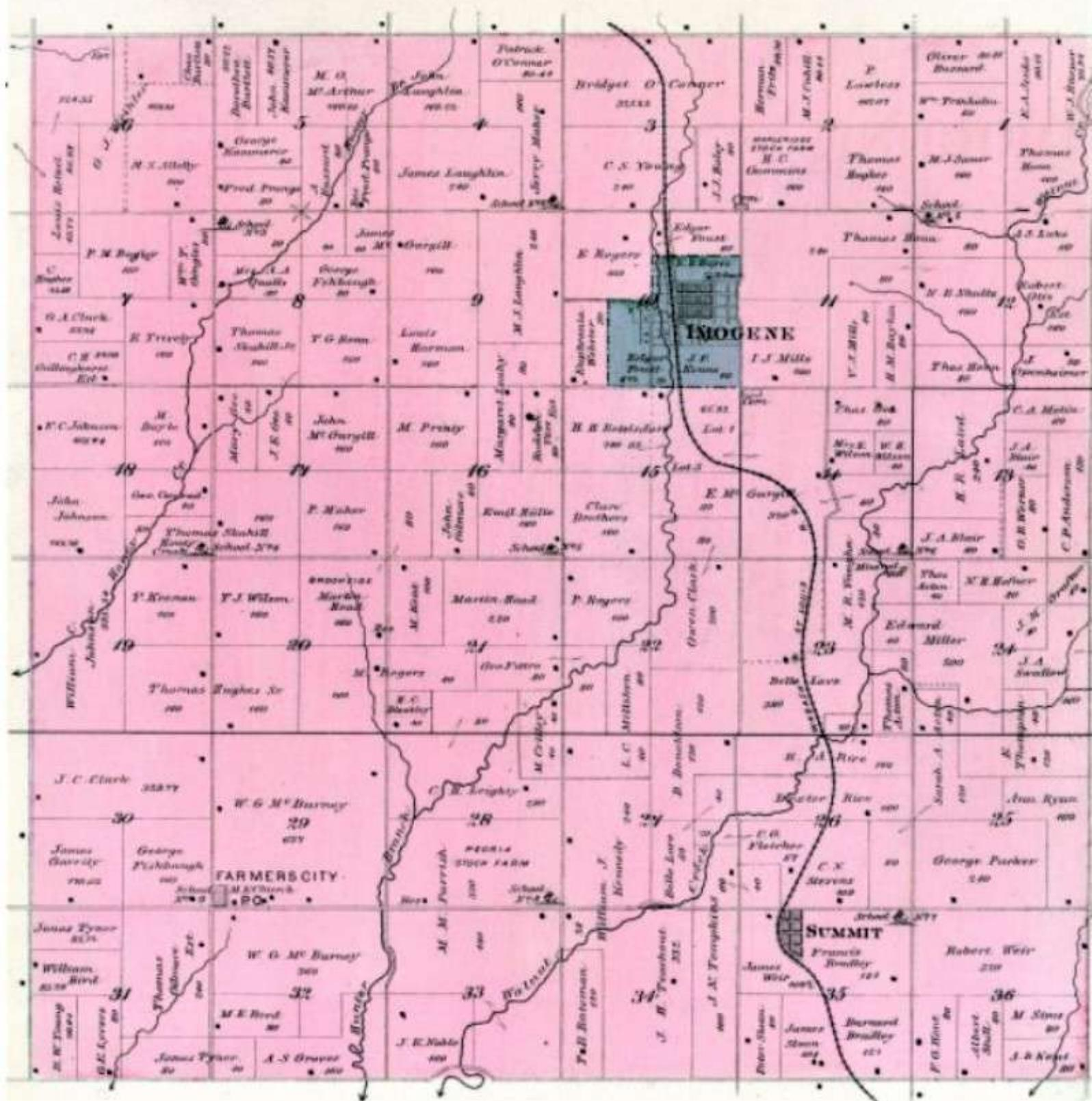
PLAT OF MONROE

FREMONT CO.

Township 70 North, Range 40 West

of the Fifth Principal Meridian.

Scale 2 Inches to the Mile.



PLAT OF

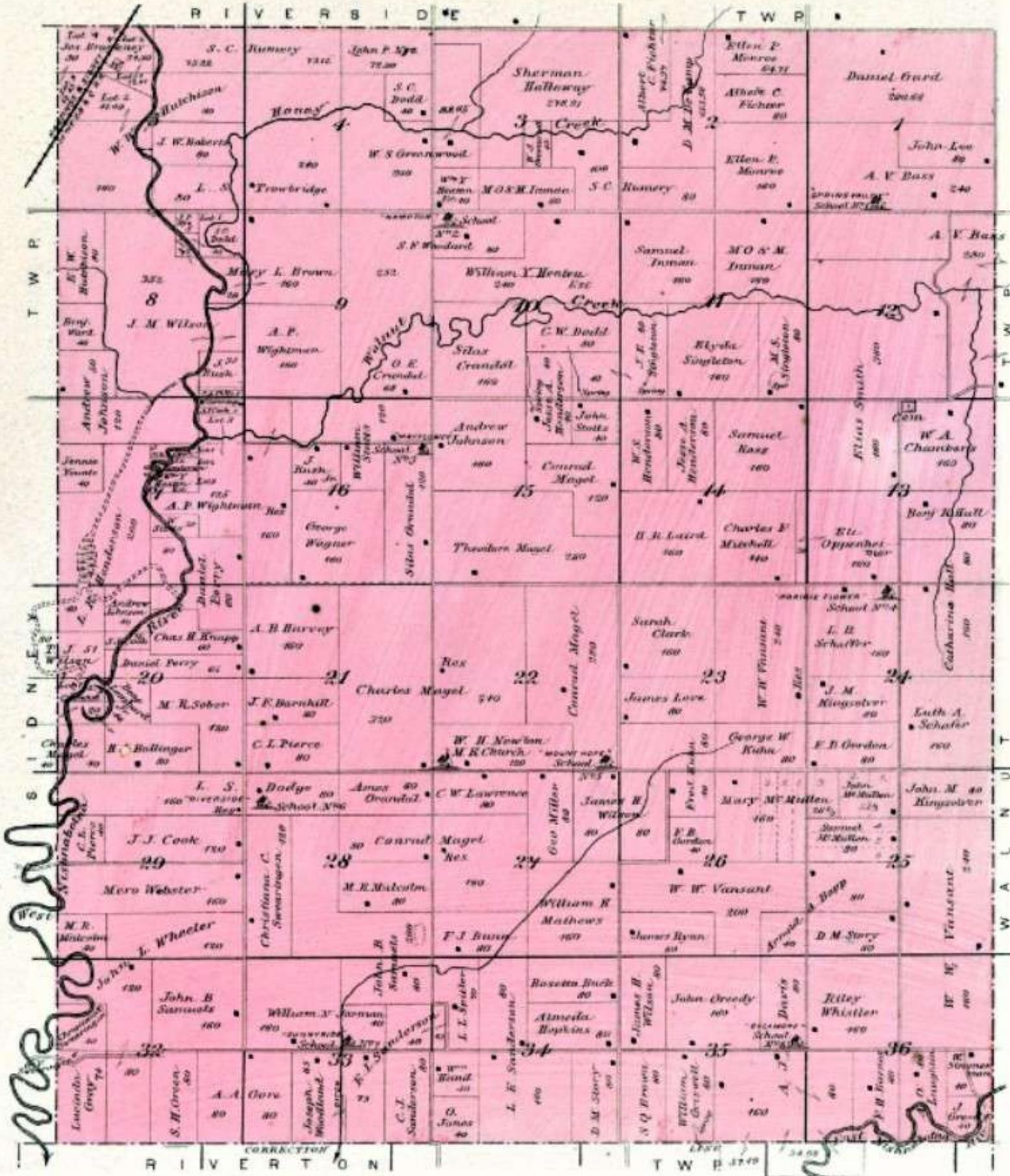
PRAIRIE

FREMONT CO.

Township 69 North, Range 41 West

of the Fifth Principal Meridian

Scale 2 Inches to the Mile



PLAT OF



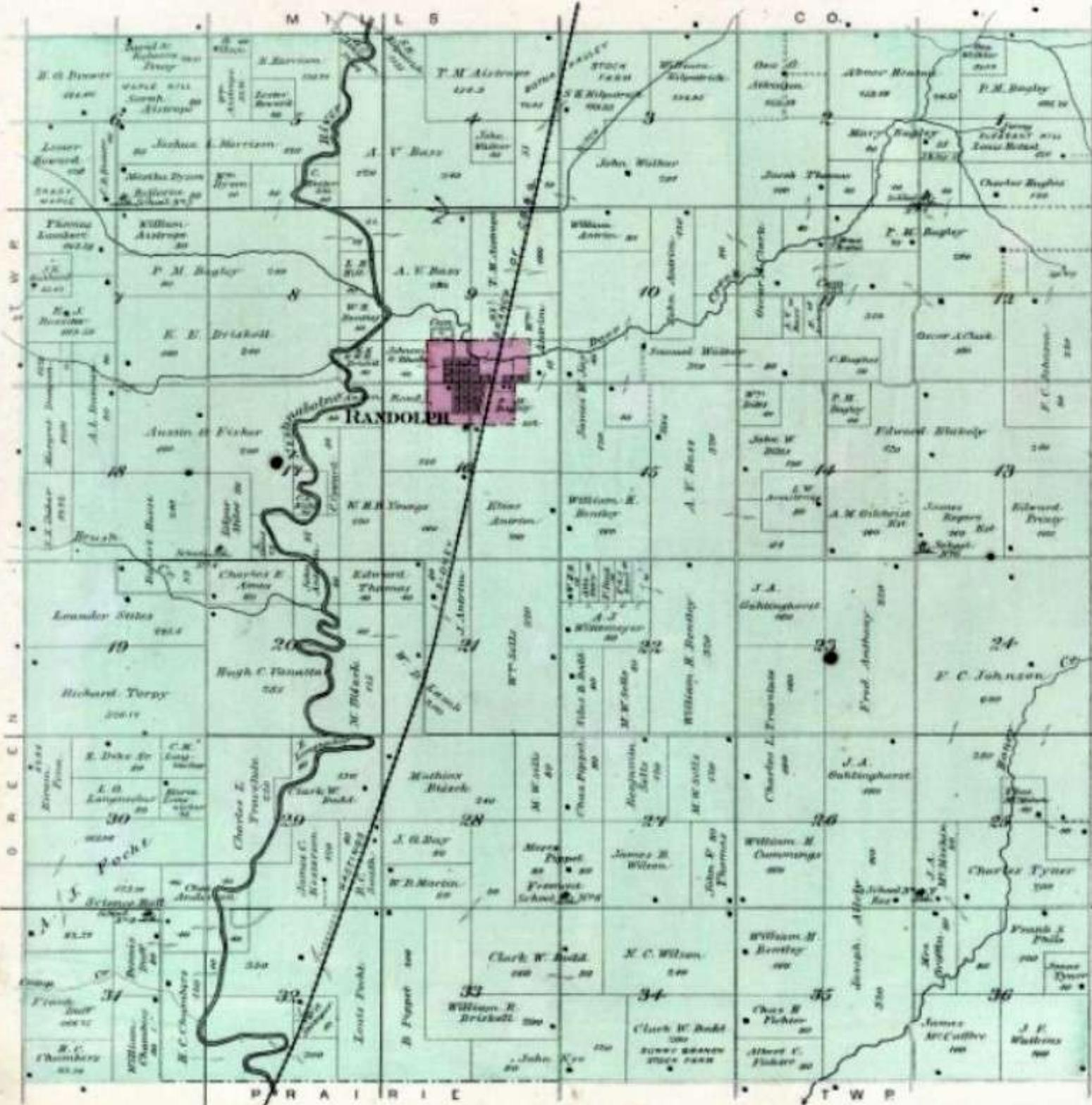
RIVERSIDE

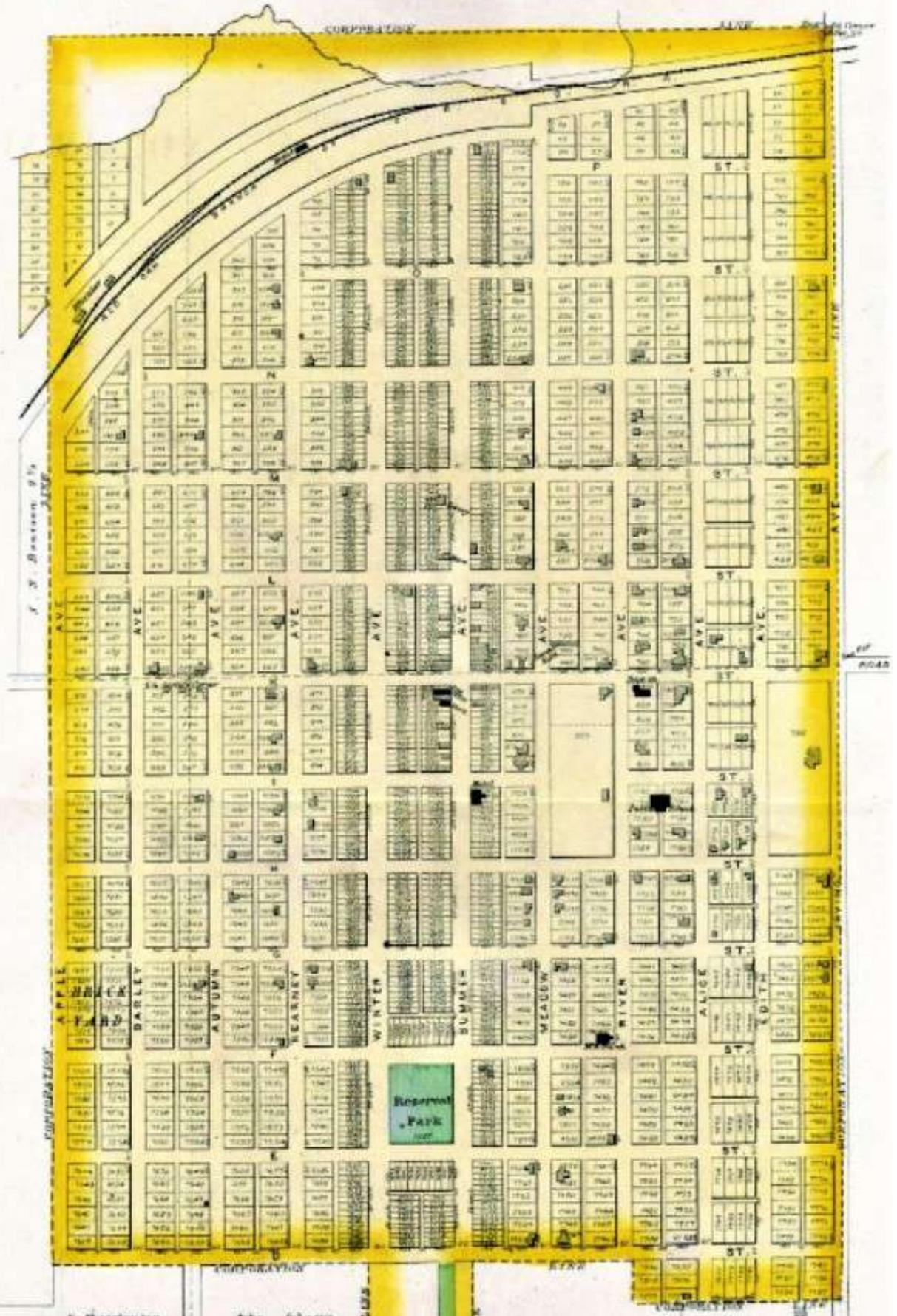
FREMONT CO.

Township 70 North. Range 41 West

of the Fifth Principal Meridian.

Scale 2 inches to the Mile.





RIVERTON

Scale 200 feet to the inch

CEMETERY

A. Christensen

John Johnson

Wm. V. Tandy

John E. Harris

PL
4040

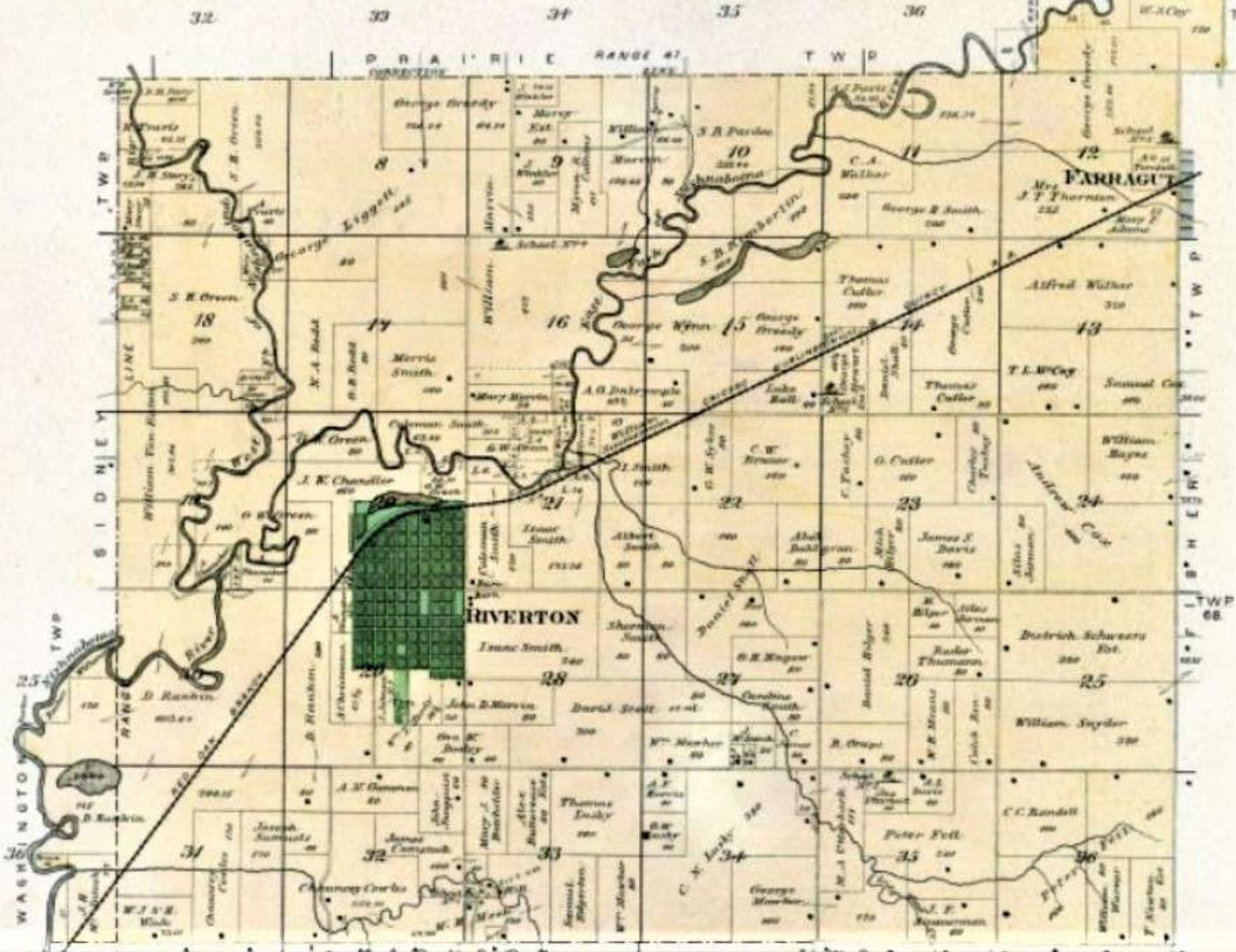
RIVERTON

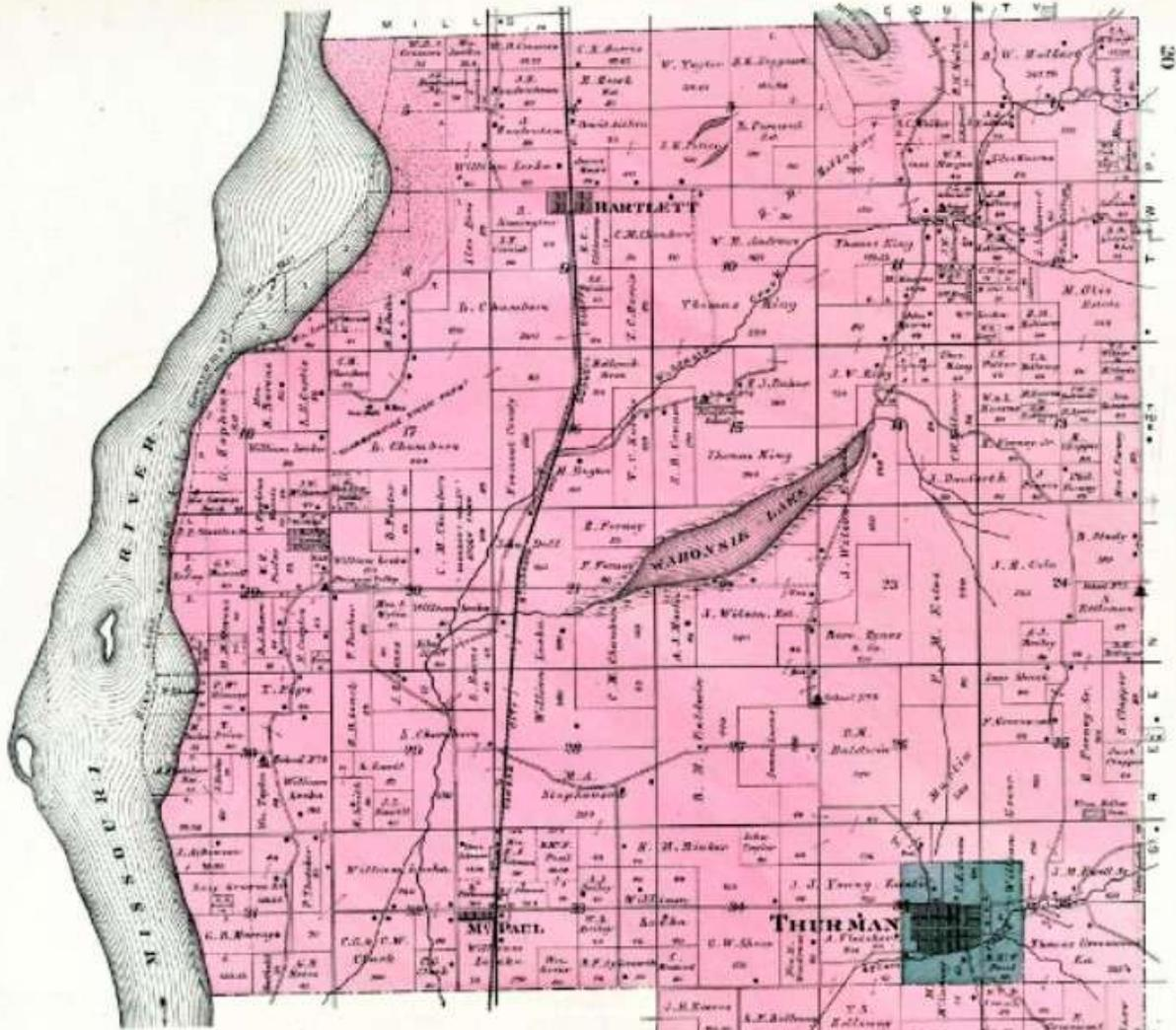
FREMONT CO.

Township 68-69 North, Ranges 41 & 42 West

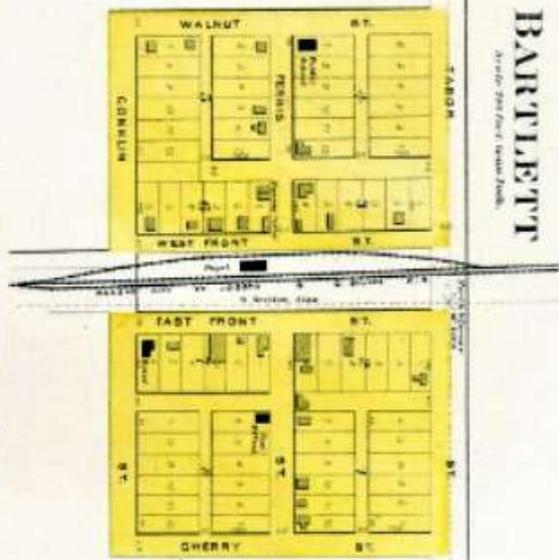

of the Fifth Principal Meridian.

Scale 2 Inches to the Mile



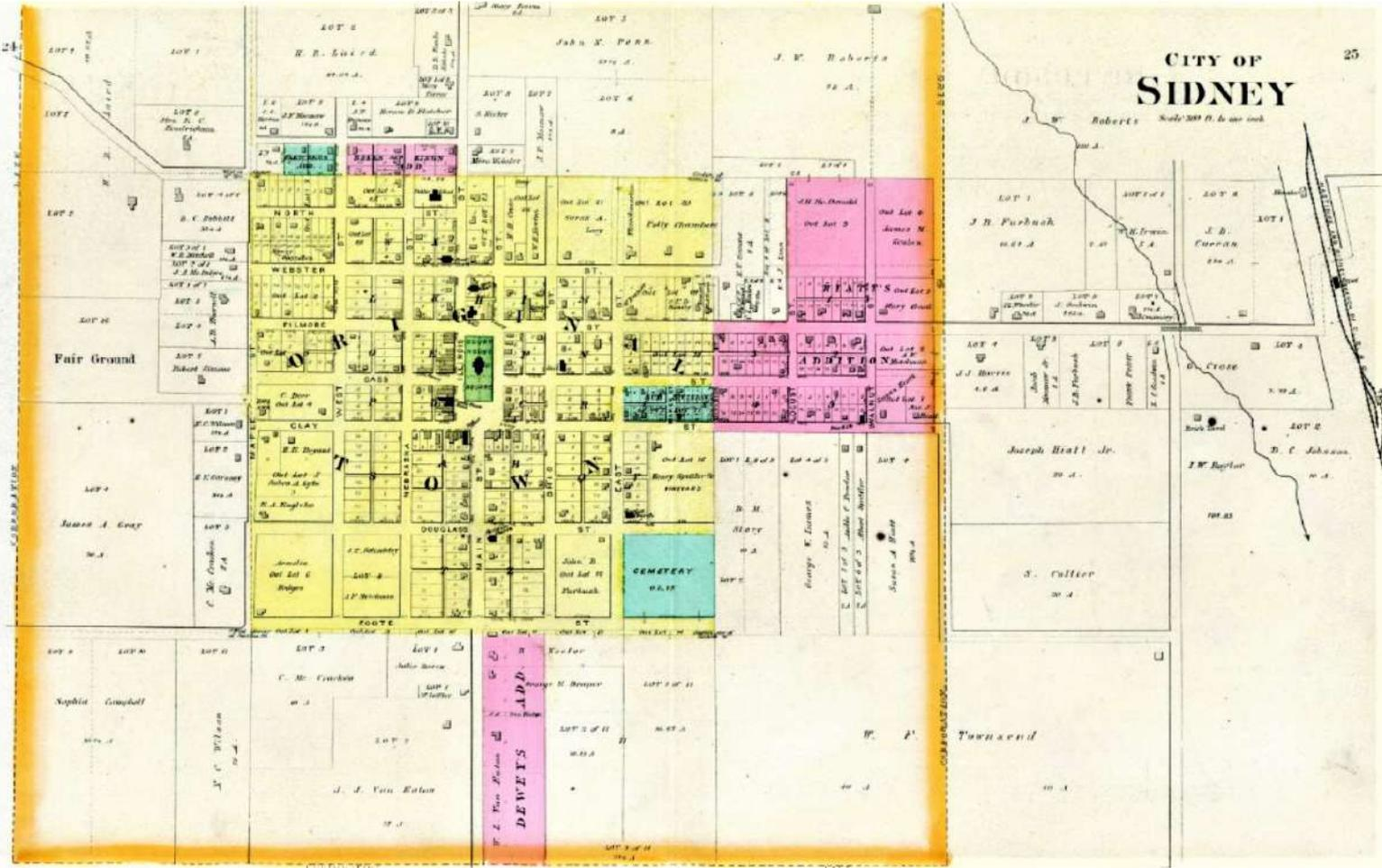


PLAT OF
SCOTT
 FREMONT CO.,
 Township 60 North, Range 43 West,
 Scale 2 inches to the Mile.
 of the Fifth Principal Meridian.



CITY OF SIDNEY

Scale 500 ft. to one inch



Fair Ground

CEMETERY

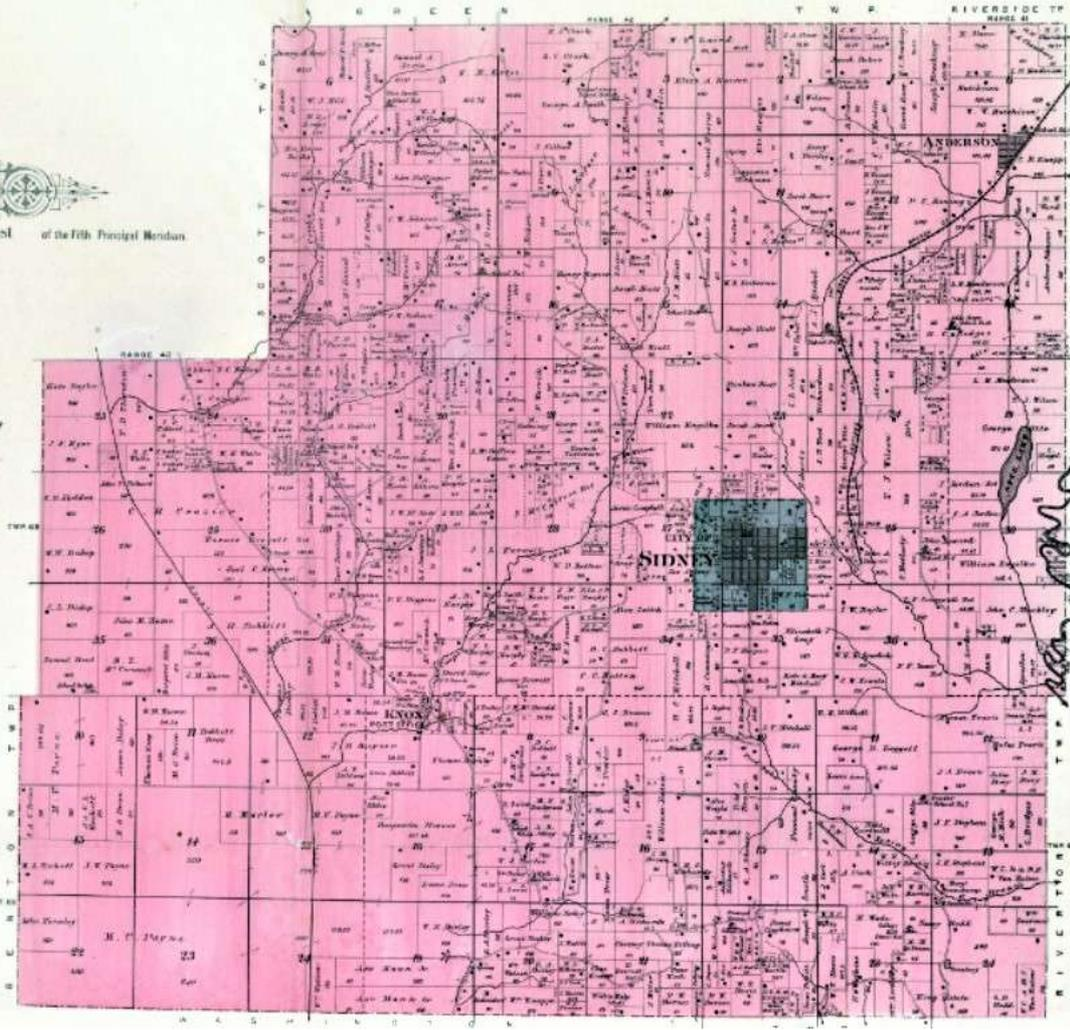
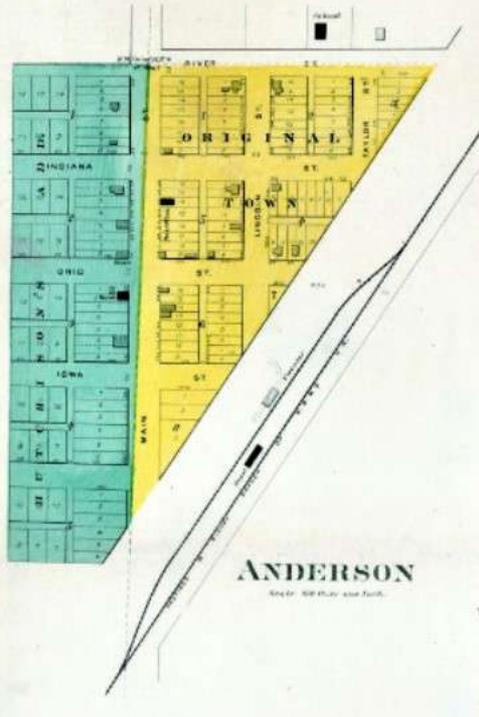
Dewets
Add.

Townsend

PLAT OF SIDNEY

FREMONT CO.

Scale 2 inches to the Mile Township 68-69 North, Ranges 41-42-43 West of the 10th Principal Meridian



C. B. Gregory

TABOR

Scale 400 ft. to one inch.

CEMETERY

W. L. Clark

MILLS COUNTY

TABOR COLLEGE
REMO
Gaston Wall
Grounds

PUBLIC
PARK

ORIGINALE

TOWN

- A. L. Smith
- B. J. Smith
- C. J. Smith
- D. J. Smith
- E. J. Smith

11
Ladd
John Ladd
12

13
Smith
Mrs. C. G. Galloway
Public School

14
Centre St
15
Public School

16
East
17
Lawrence

20
Matthews

19
Behm Hill

18
Williams

19
Lawrence

James E. Smith
30 Acres

E. A. Matthews
30 Acres

Lucy Harrison
30 Acres

30 Acres
35 Acres
35 Acres

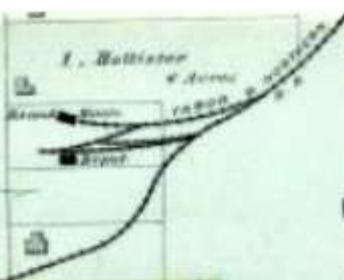
W. B. Rhode
30 Acres

E. D. Lawrence
30.25 Acres
John F. Southern
20.5 Acres

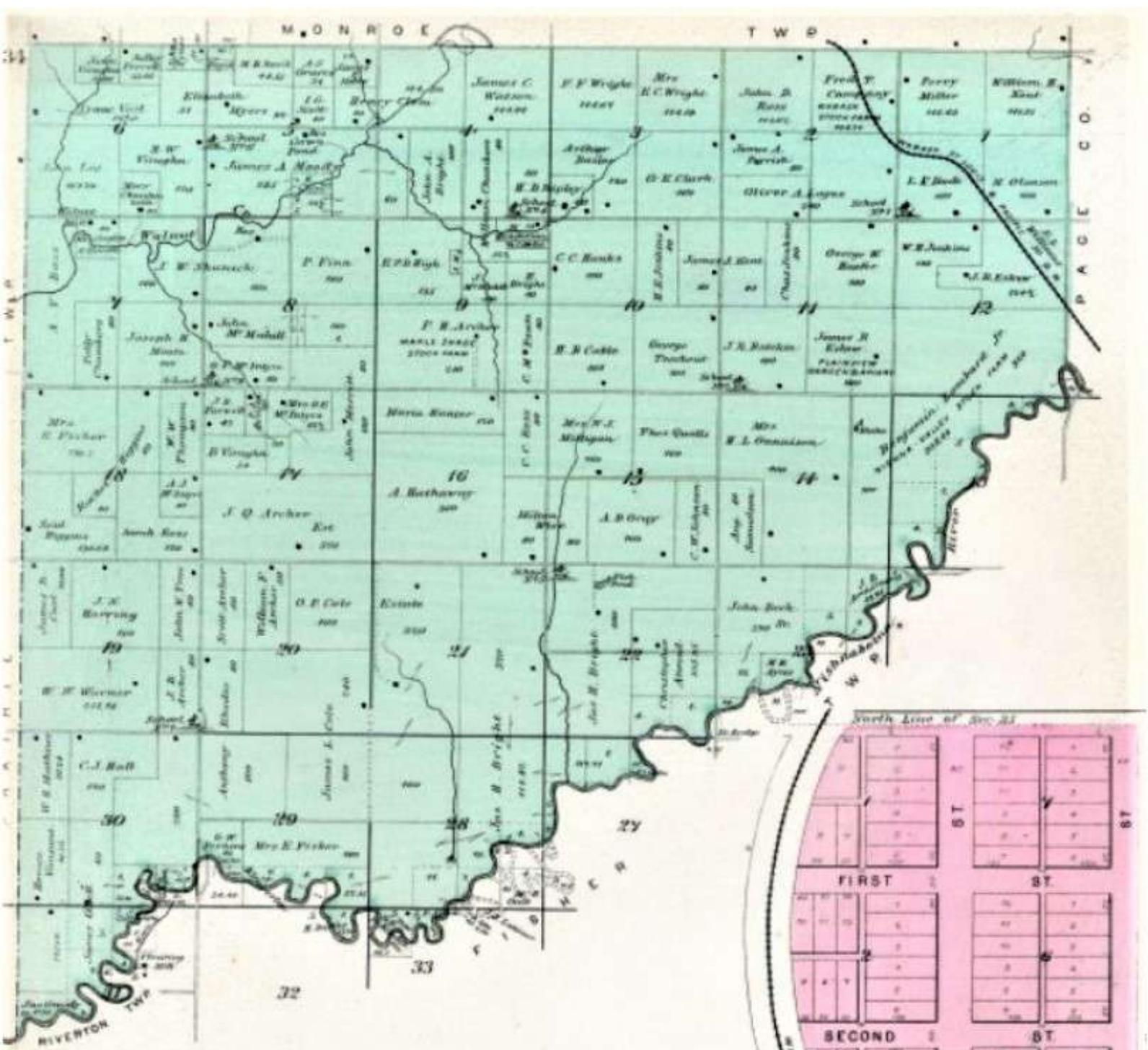
COUNTY CARPENTERS ADDITION
A. S. Priddy
19 Acres
W. B. Rhodes
19 Acres

Jonathan Linnert
St. A.
William Linnert
60 A.
W. O. Clark
40 A.

Lot B.
Mrs. M. C. Gustin
10.5 Acres



C. M. Carmichael
15 Acres



PLAT OF
WALNUT

FREMONT CO.

Township 69 North, Range 40 West

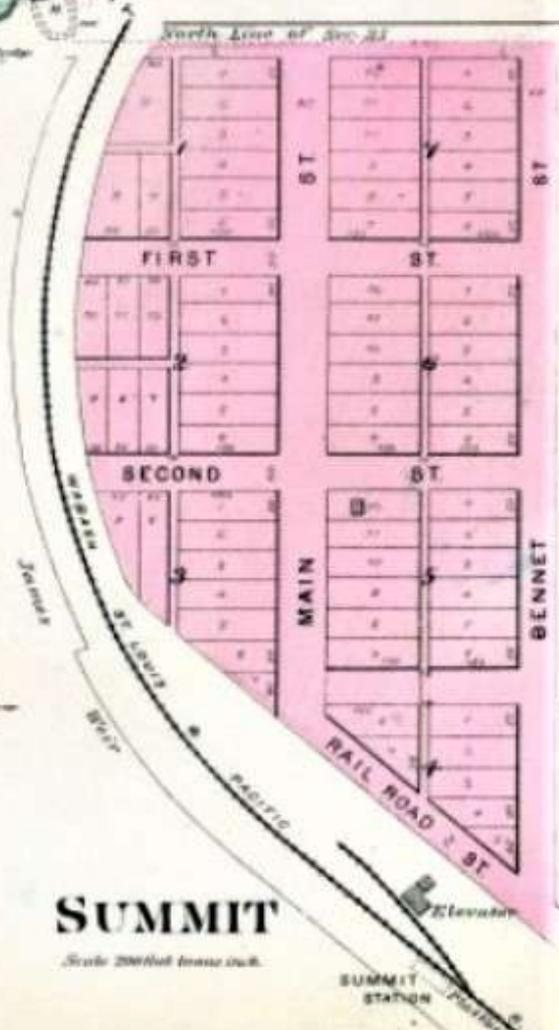
Scale 2 Inches to the Mile.

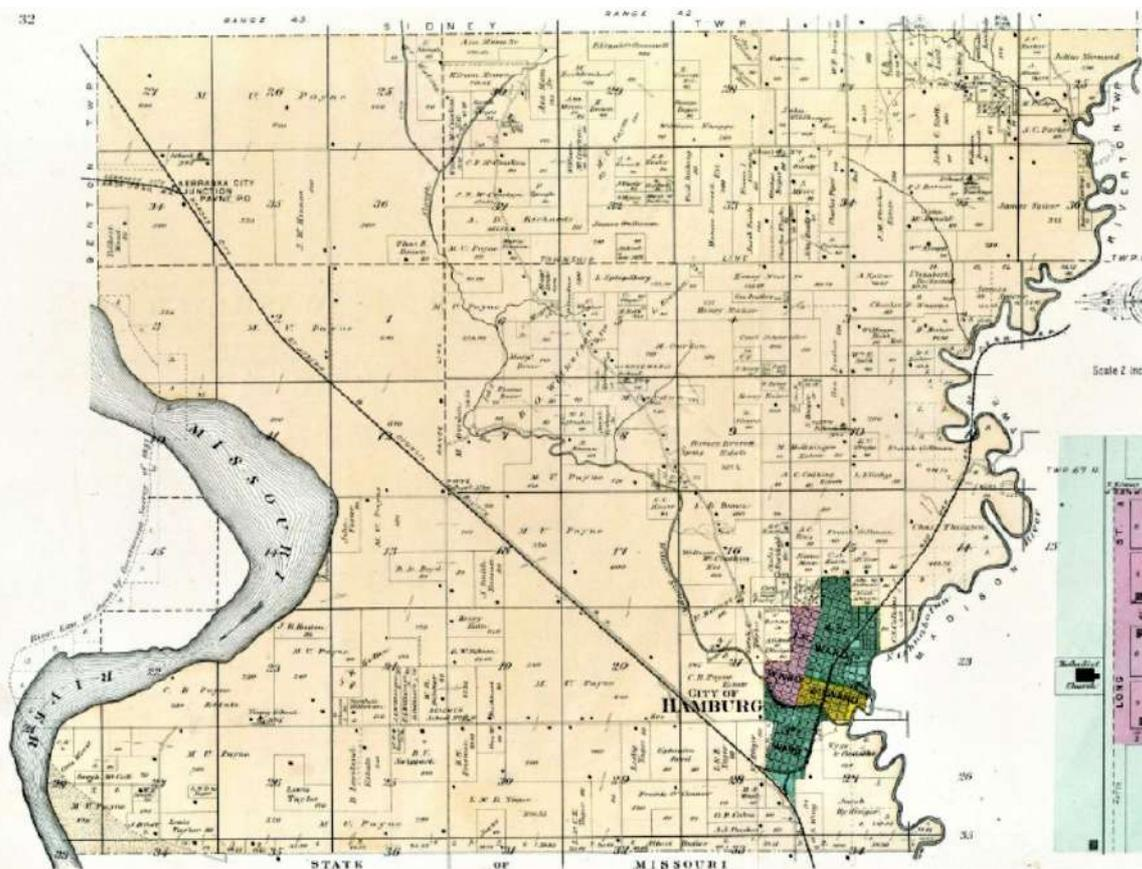
of the Fifth Principal Meridian.

SUMMIT

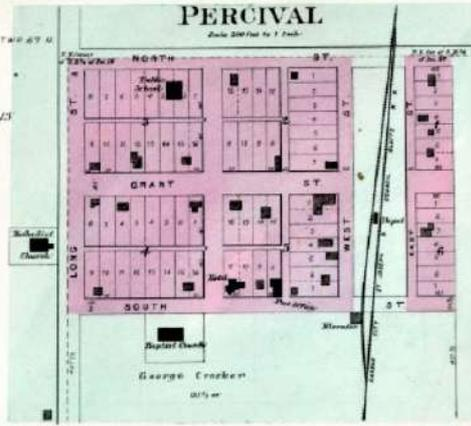
Scale 200 feet to an inch.

SUMMIT STATION





PLAT OF WASHINGTON
 FREMONT CO.
 Township 66 North, Ranges 42 & 43 West
 of the 7th Principal Meridian.
 Scale 2 inches to the Mile.



PERCIVAL
 Scale 200 Feet to 1 Inch