



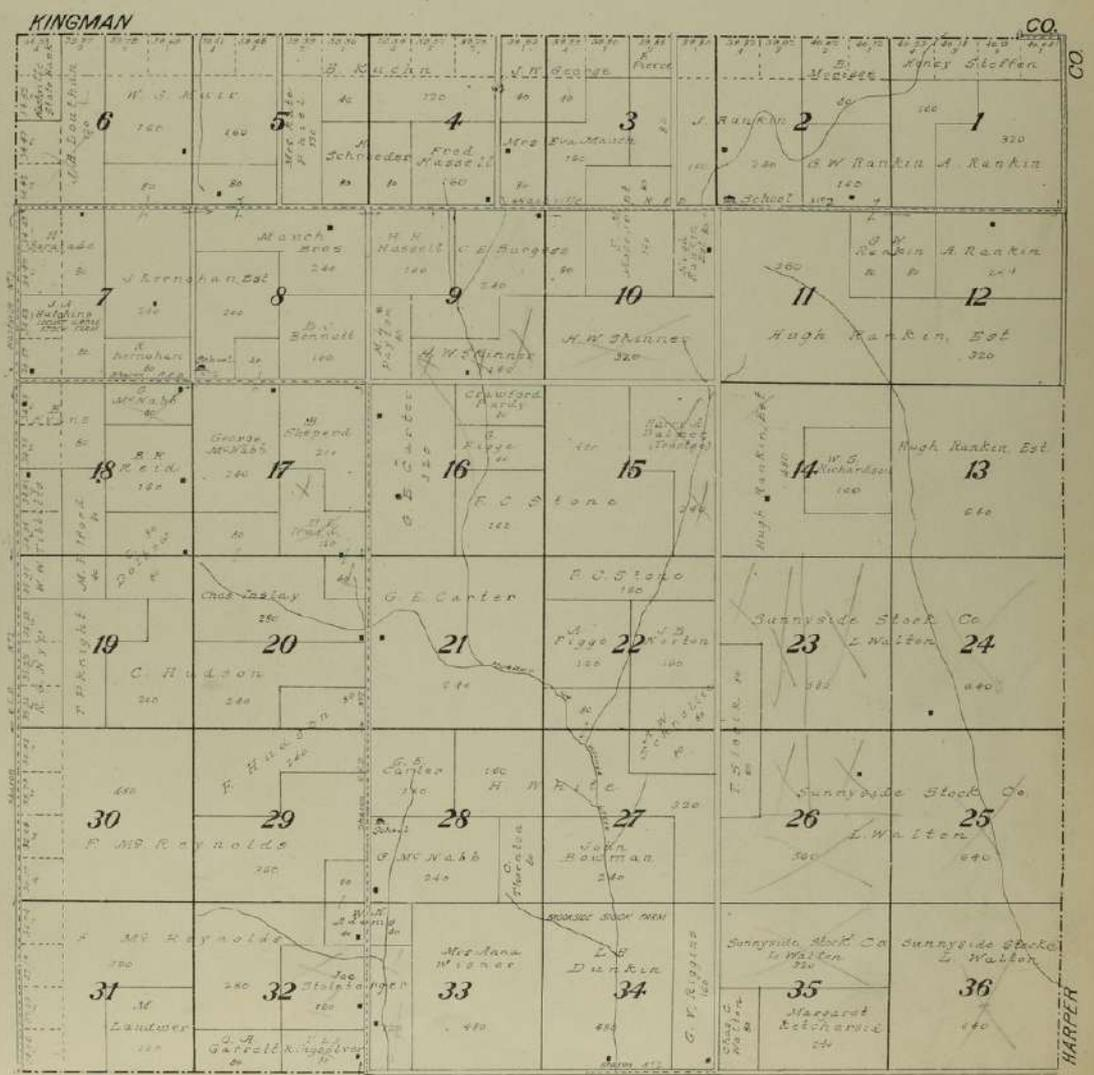
OUTLINE MAP OF  
**BARBER COUNTY**  
 KANSAS

Scale 3/4 of 1 inch to 1 mile

MAP OF  
**TOWNSHIP 31 S., RANGE 10 W.**  
 OF THE 6th P. M.

Scale 1 1/4 inches to 1 mile

39.80  
 39.52  
 39.92  
 2.39  
 21  
 478.54



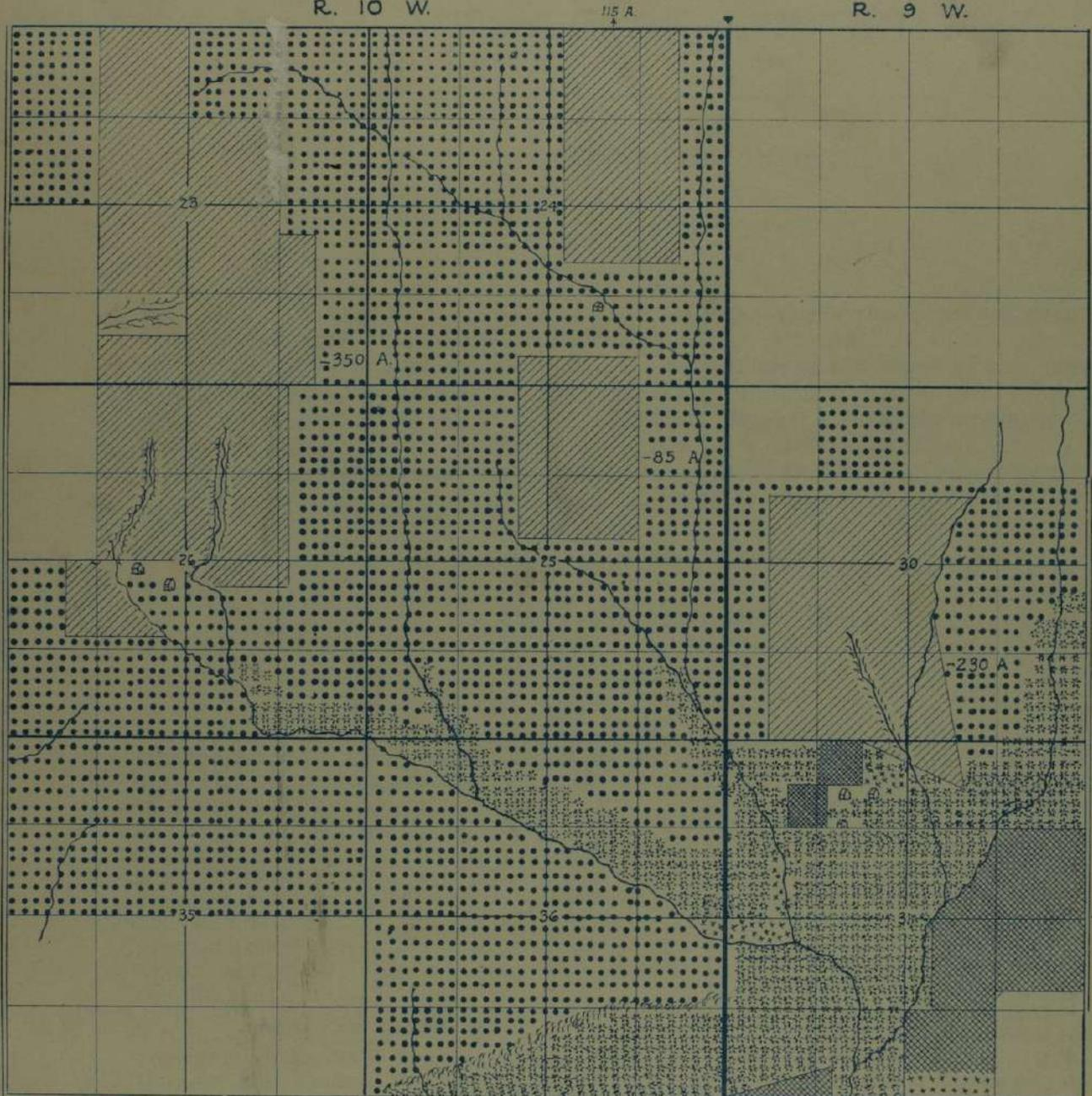
# WALTON RANCH

Townships 31-32 South Ranges 9-10 West  
BARBER & HARPER COUNTIES



BARBER CO.  
R. 10 W.

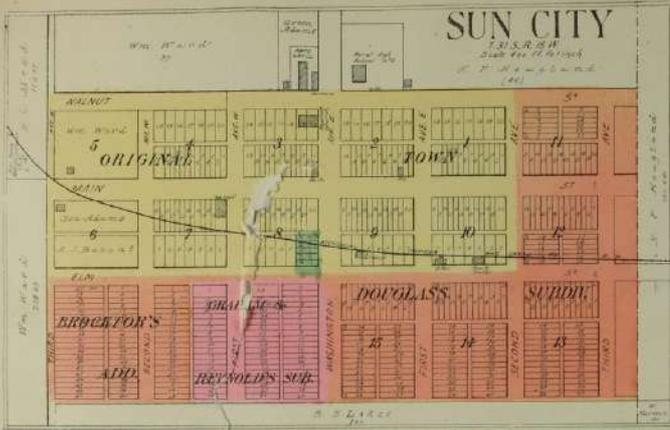
HARPER CO.  
R. 9 W.



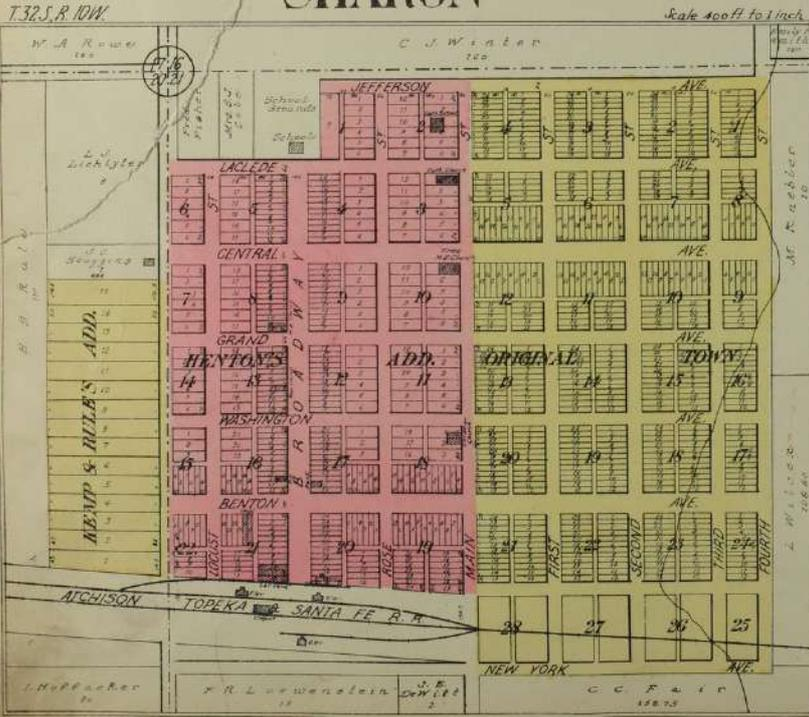
T. 31 S.

T. 32 S.

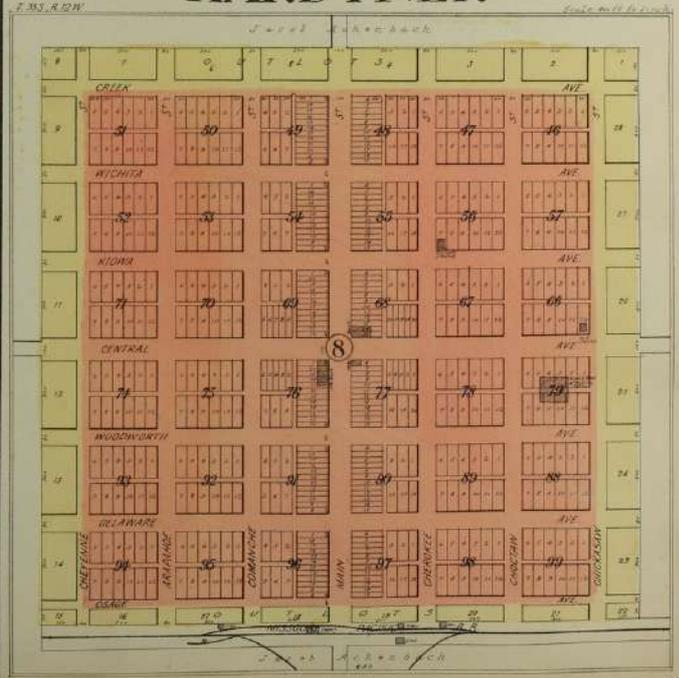
- |                        |  |        |  |
|------------------------|--|--------|--|
| Bottom Land Cultivated |  | Rough  |  |
| Bottom Land Pasture    |  | Timber |  |
| Upland Cultivated      |  | Road   |  |
| Upland Pasture         |  |        |  |



# SHARON

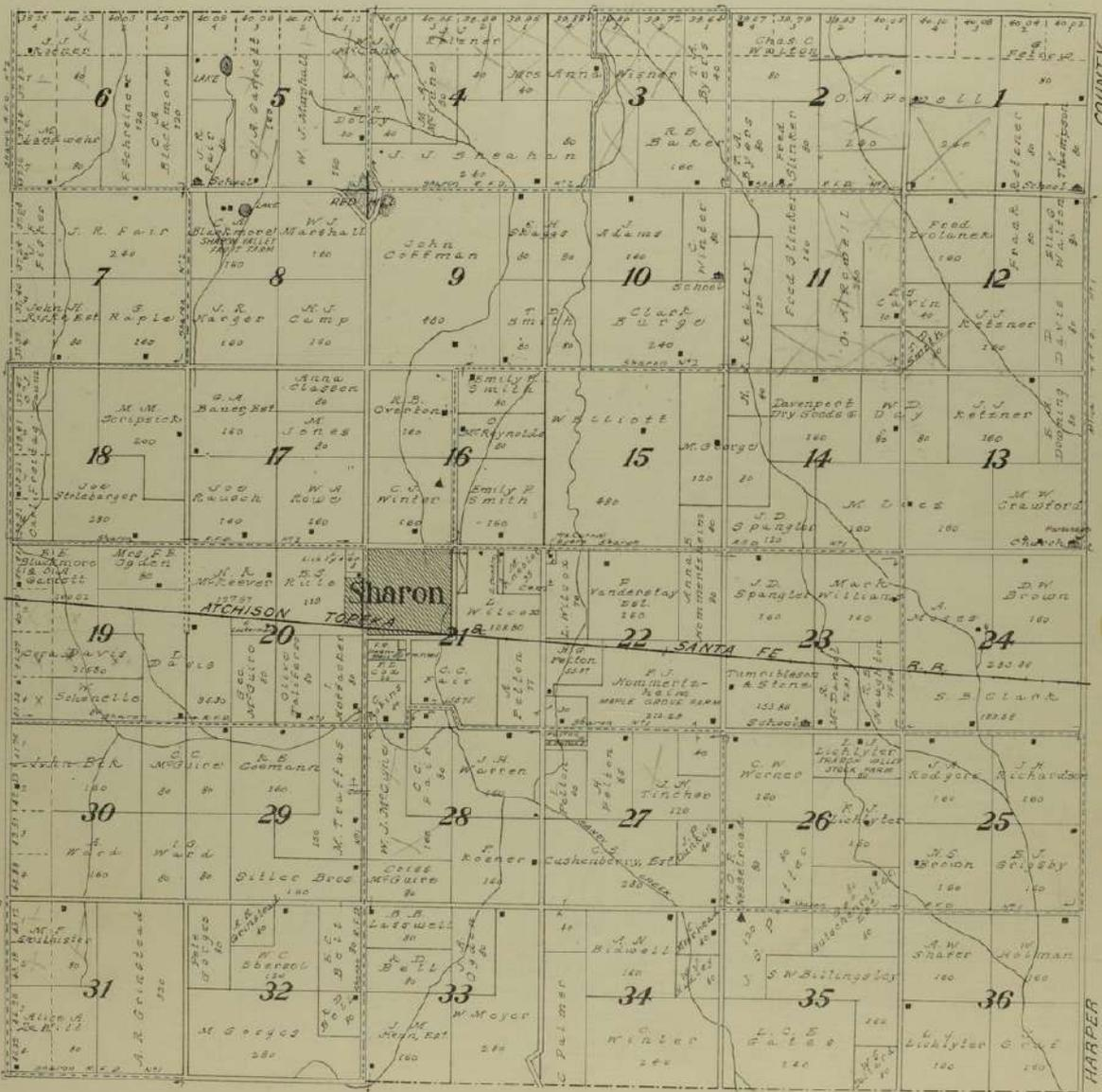


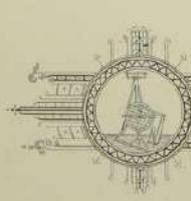
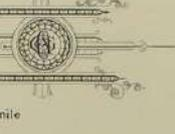
# HARDTNER



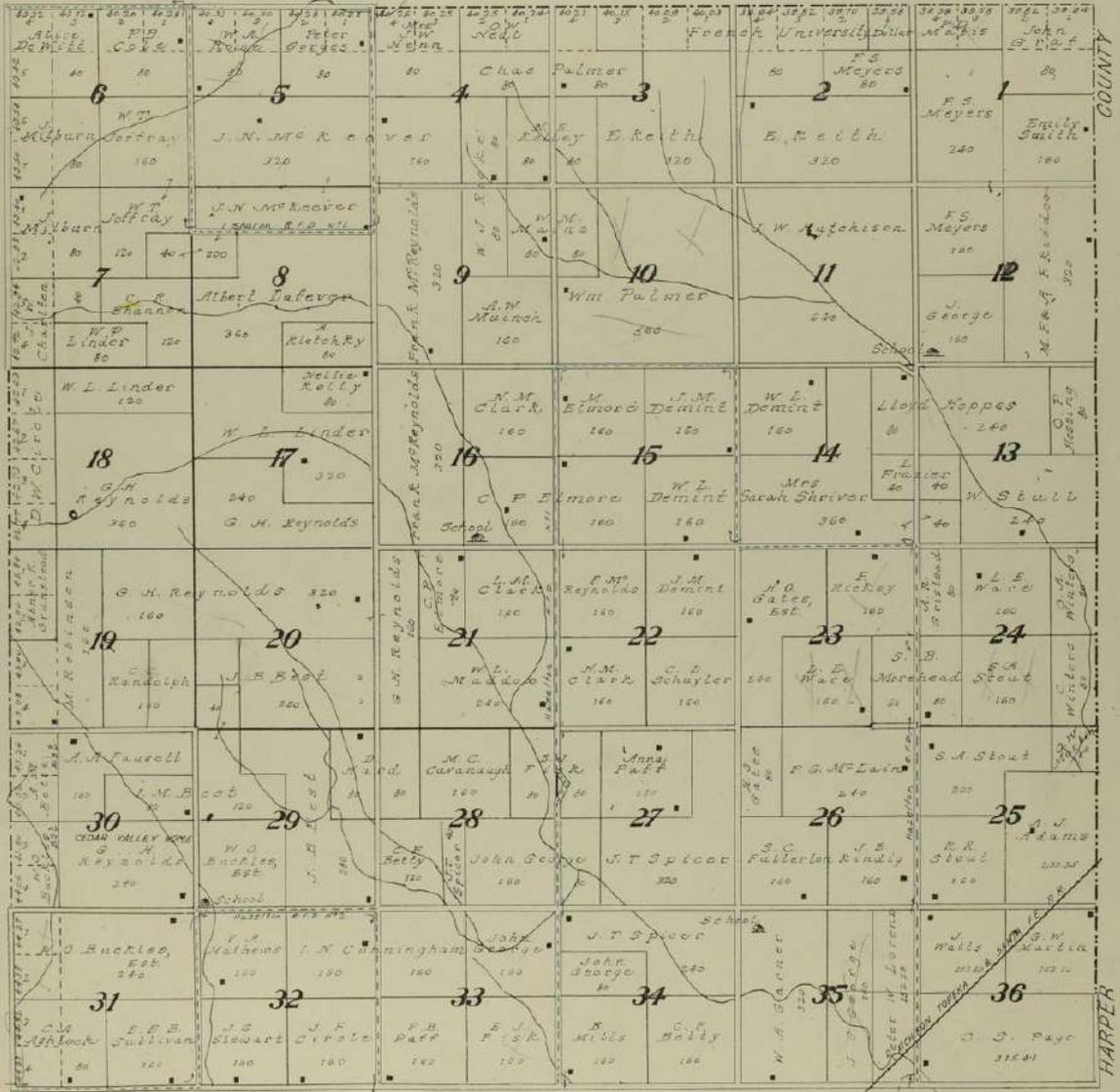
Handwritten notes: 0021, 1-1-1, 1-1-1, 1-1-1


  
**MAP OF**  
**TOWNSHIP 32 S., RANGE 10 W.**  
**OF THE 6th P. M.**  
 Scale 1 1/4 inches to 1 mile

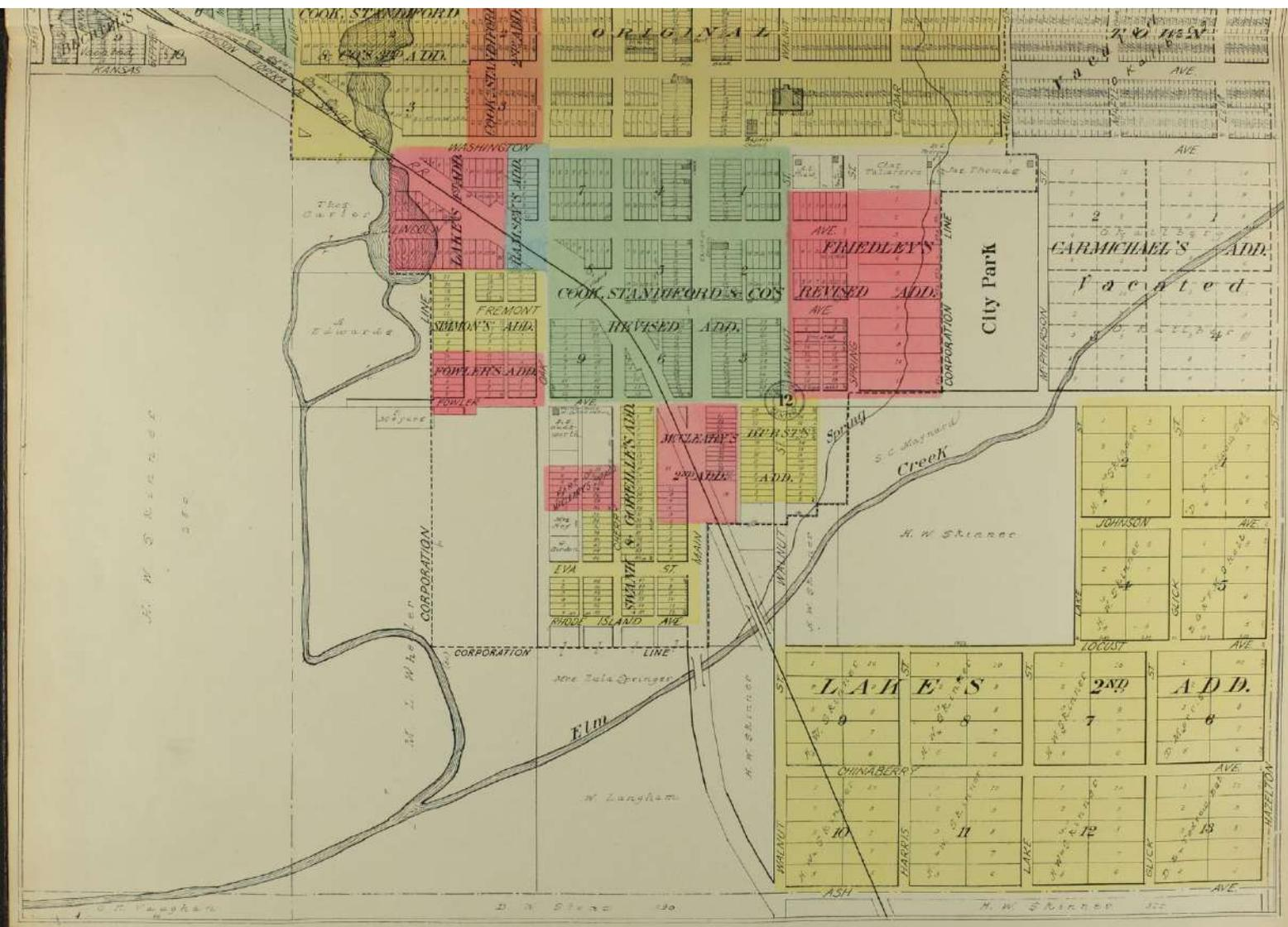



**MAP OF**  
**TOWNSHIP 33 S., RANGE 10 W.**  
 OF THE 6th P. M. 

Scale 1 1/4 inches to 1 mile



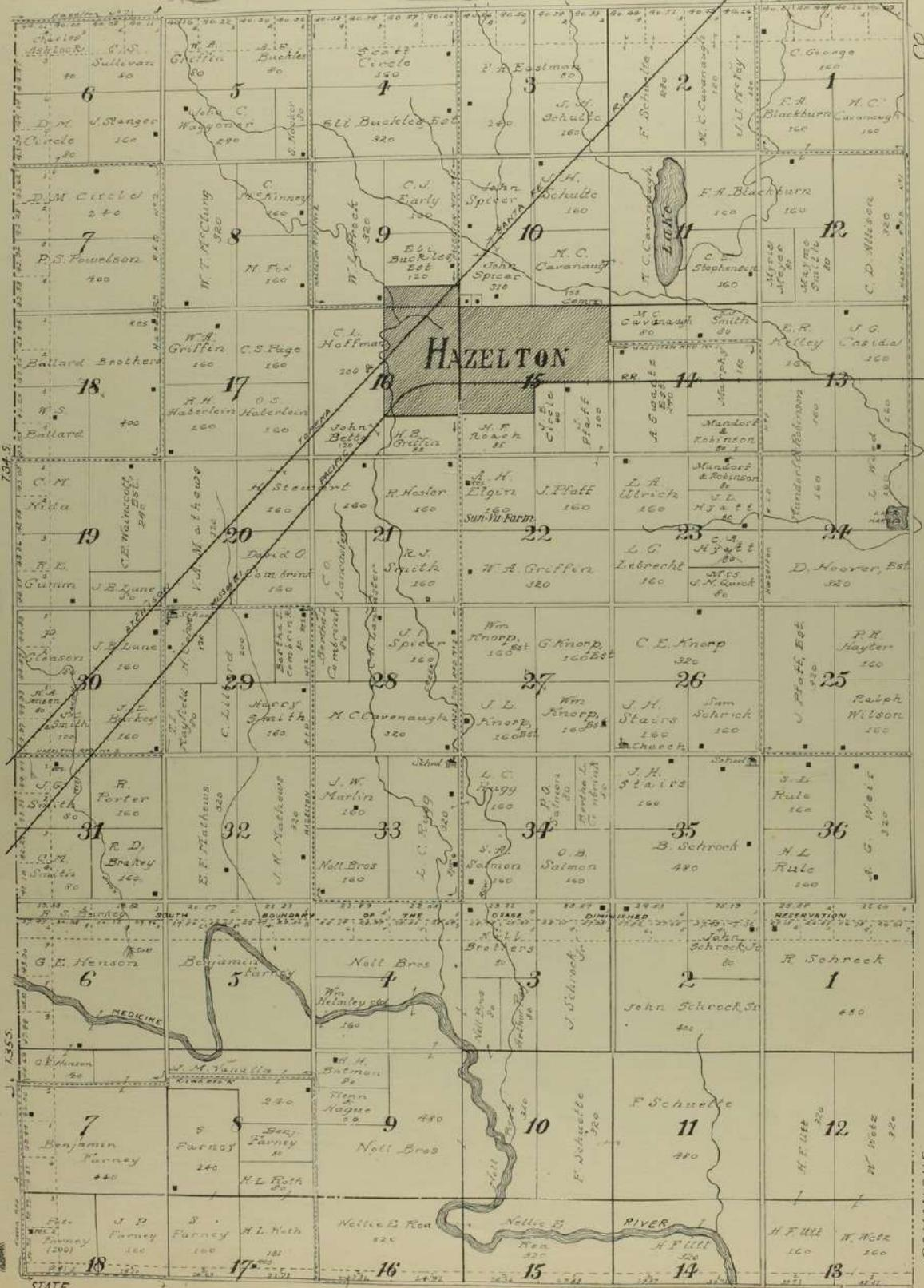


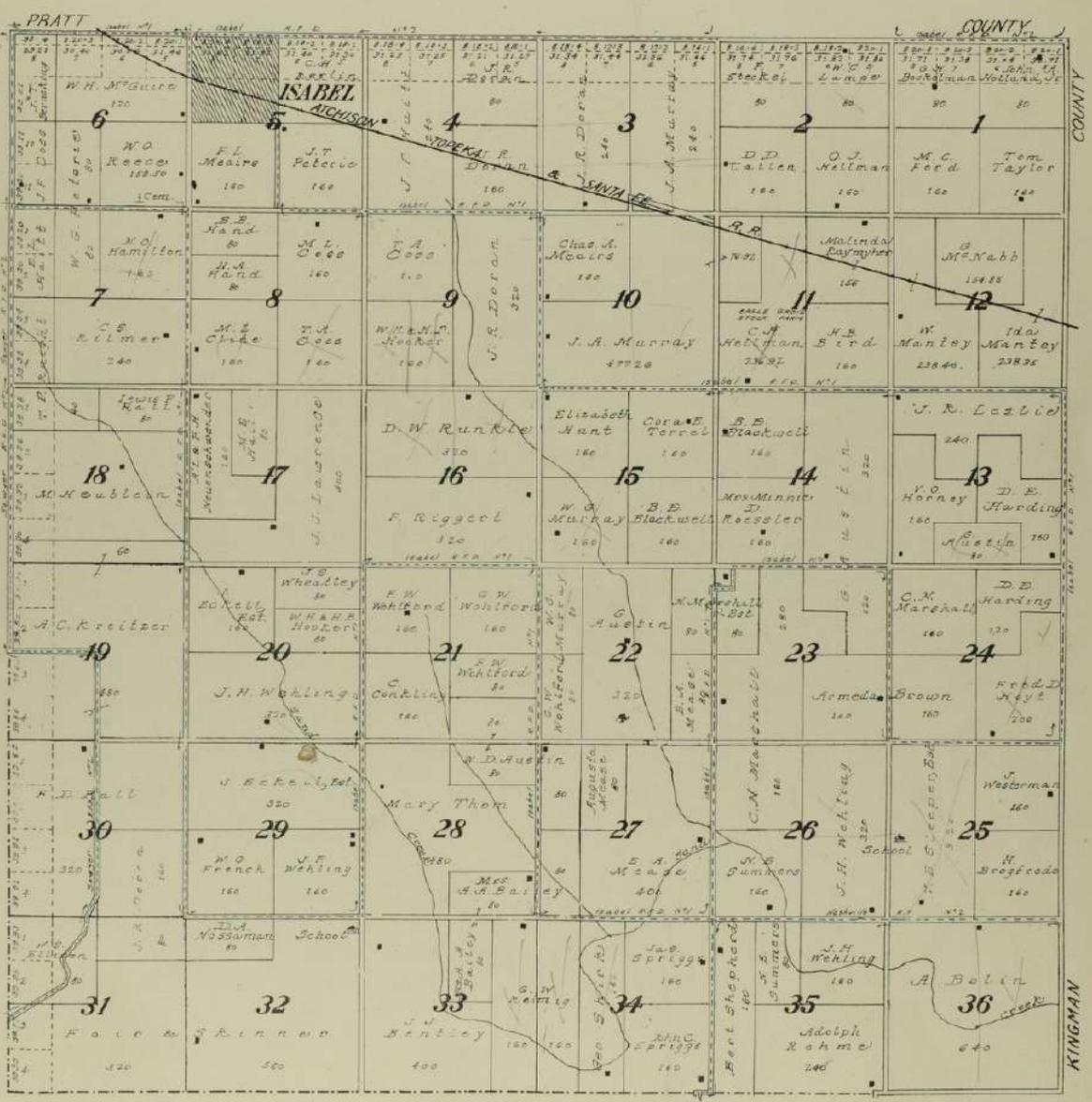


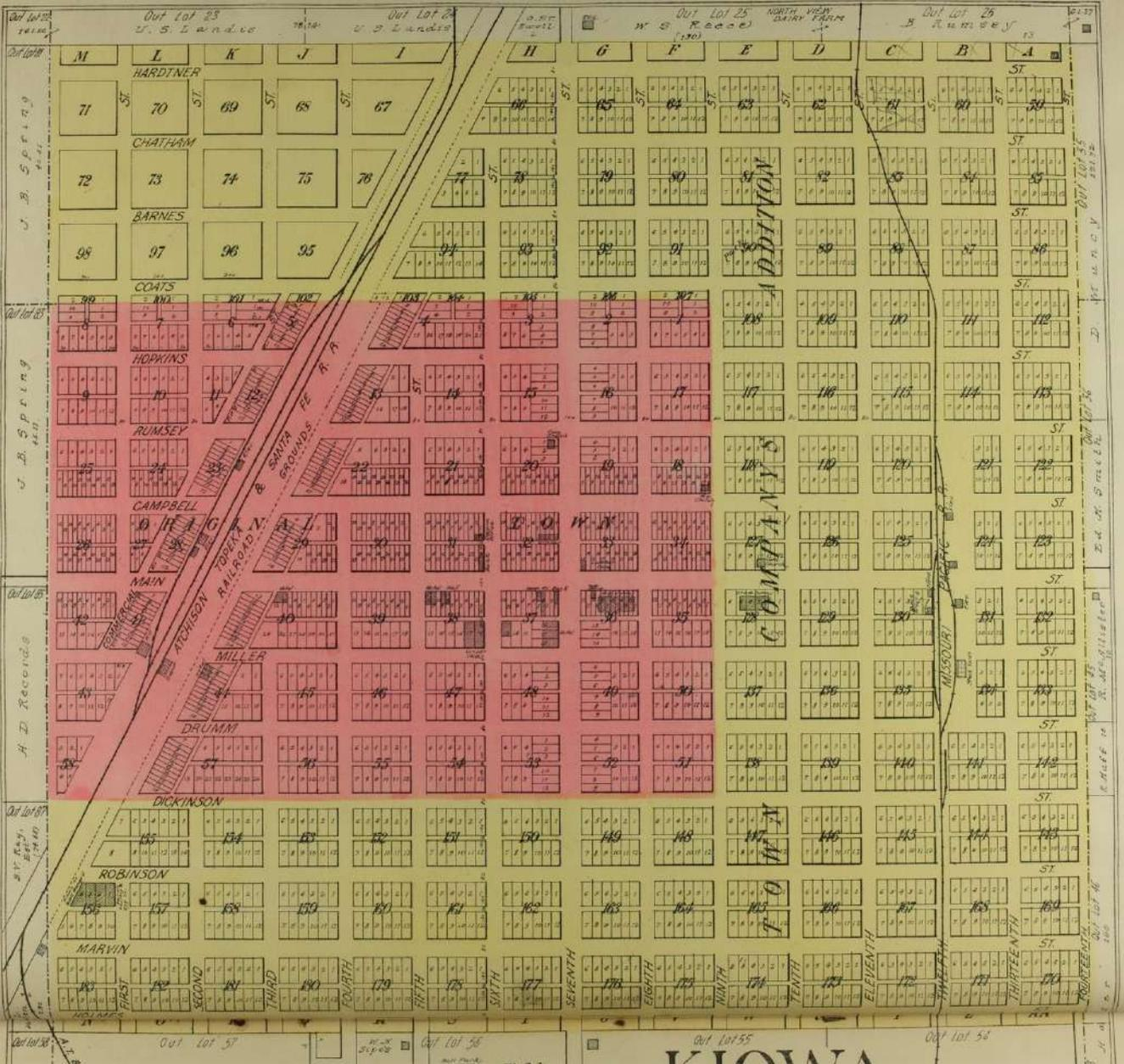


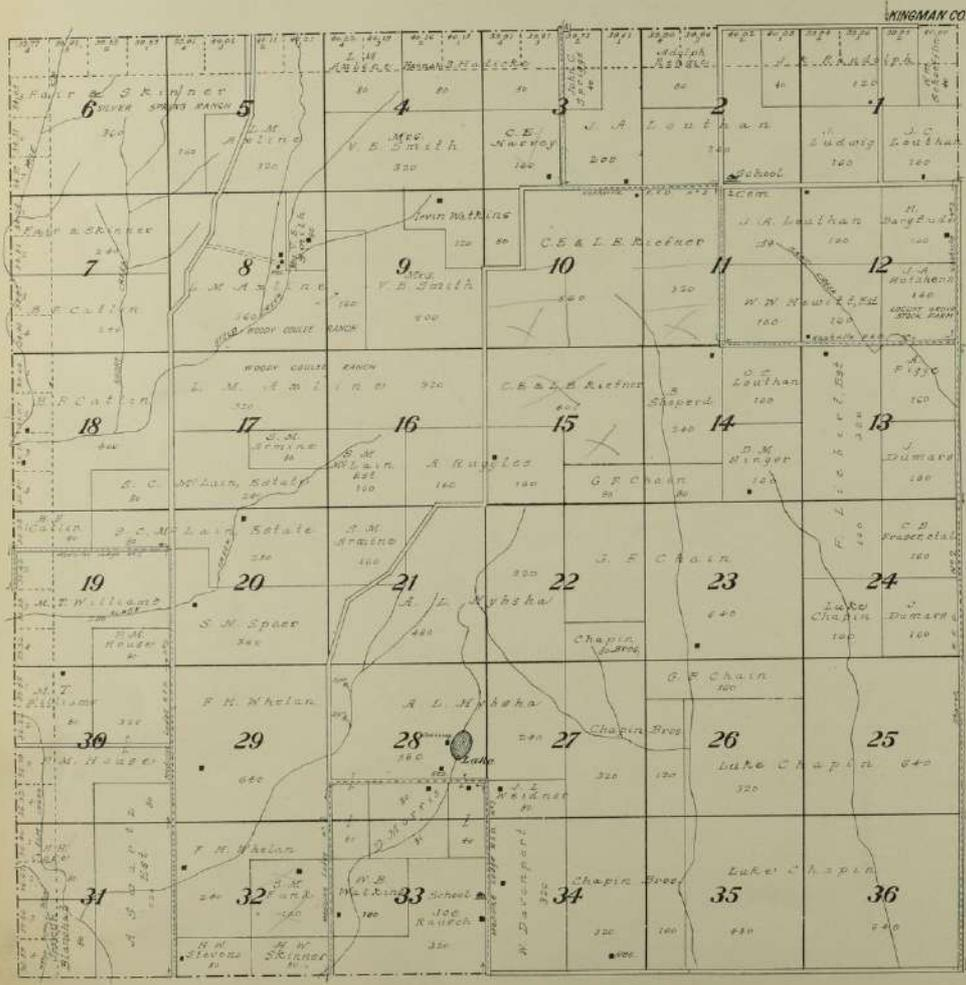

MAP OF  
TOWNSHIP 34 S., RANGE 10 W. and  
FRACTIONAL TOWNSHIP 35 S., RANGE 10 W.

OF THE 6th P. M. Scale 1 1/4 inches to 1 mile










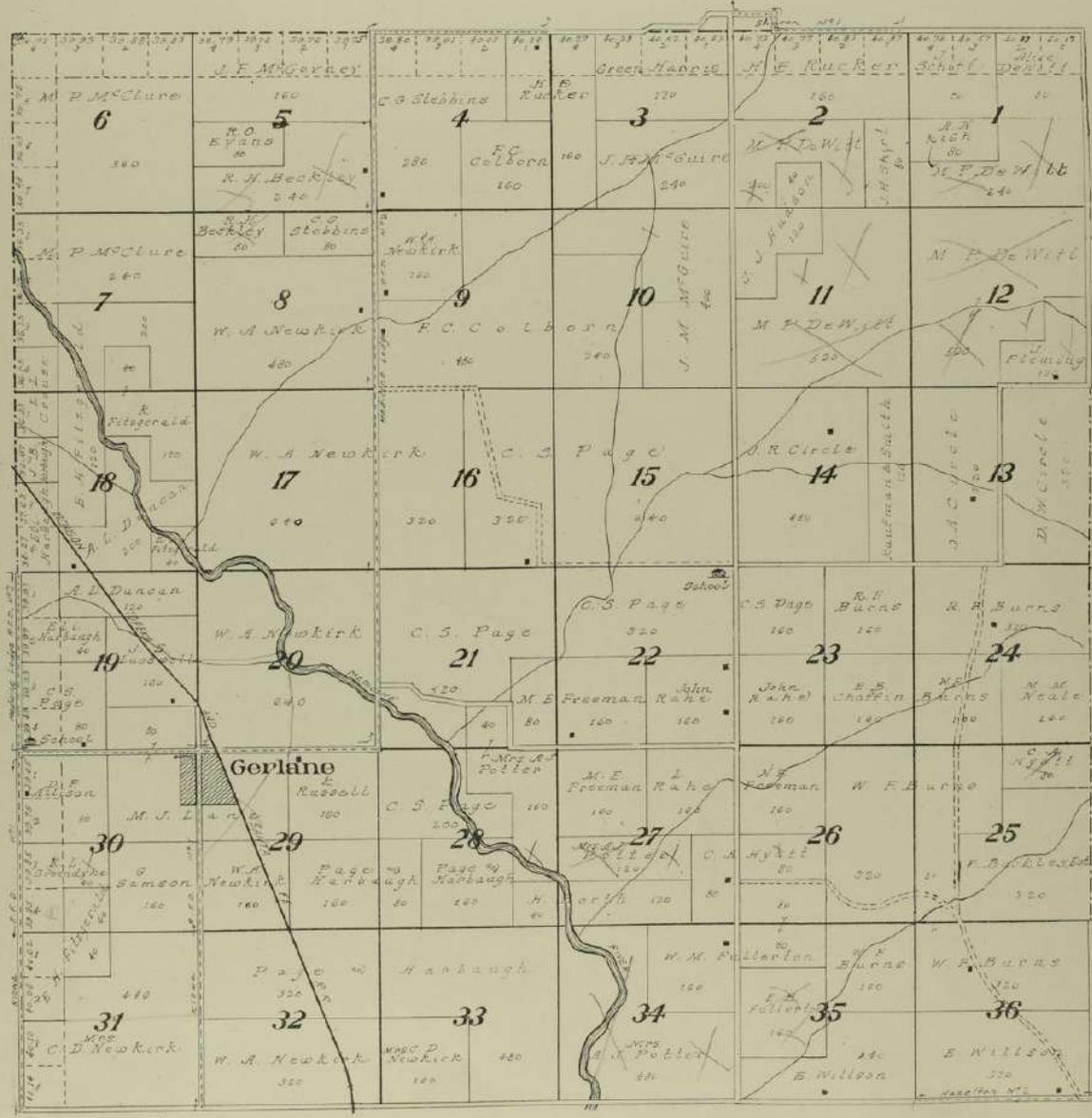
**TOWNSHIP 31 S., RANGE 11 W.**  
 OF THE 6th P. M.  
 Scale 1 1/4 inches to 1 mile

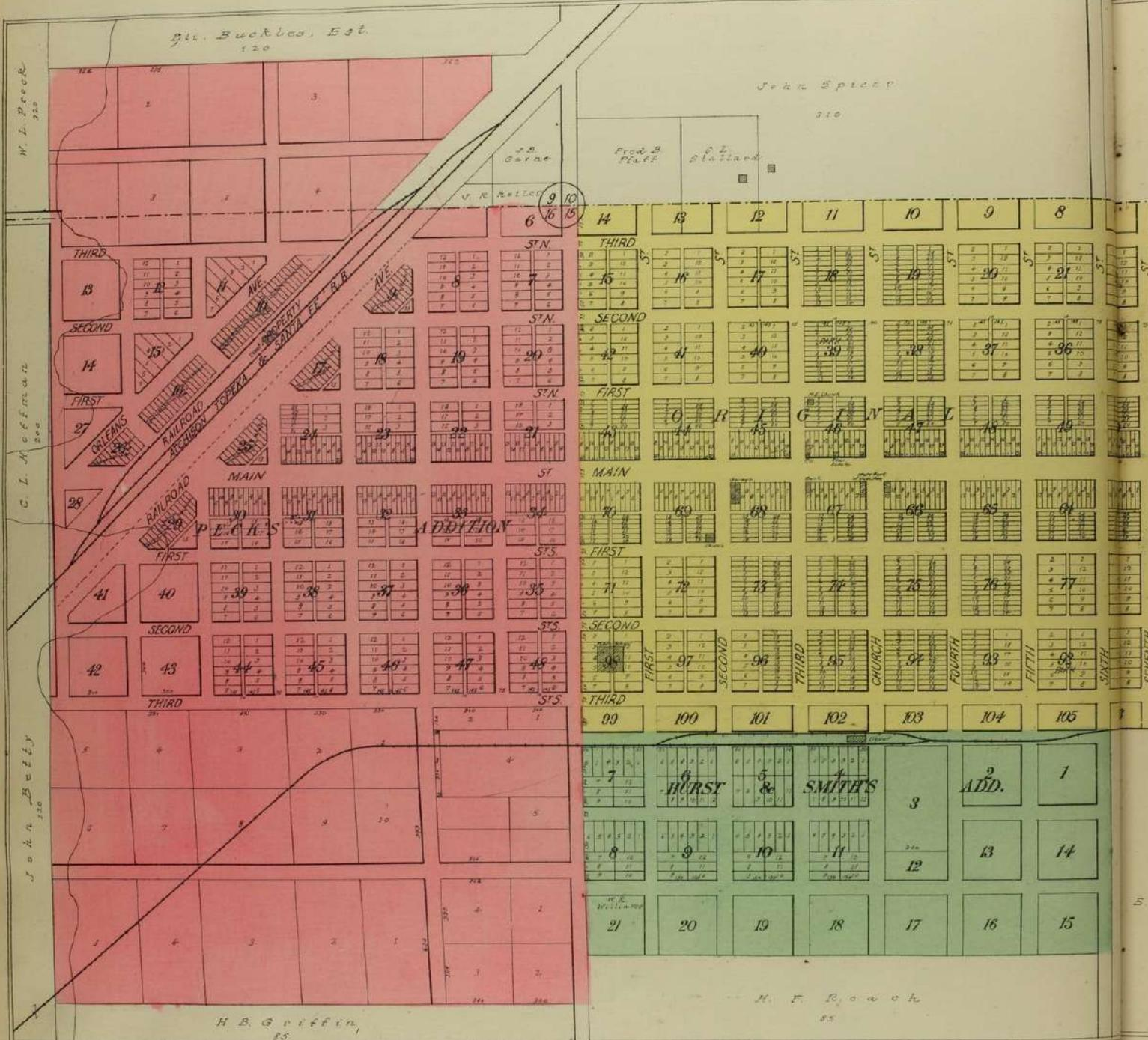





**MAP OF**  
**TOWNSHIP 33 S., RANGE 11 W.**  
 OF THE 6th P. M.

Scale 1 1/4 inches to 1 mile





M. C. Caranagh

158

320

11  
12  
13  
14

M. C. Caranagh

7	6	5	4	3	2	1
1	2	3	4	5	6	7
8	9	10	11	12	13	14
15	16	17	18	19	20	21
22	23	24	25	26	27	28
29	30	31	32	33	34	35
36	37	38	39	40	41	42
43	44	45	46	47	48	49
50	51	52	53	54	55	56
57	58	59	60	61	62	63
64	65	66	67	68	69	70
71	72	73	74	75	76	77
78	79	80	81	82	83	84
85	86	87	88	89	90	91
92	93	94	95	96	97	98
99	100	101	102	103	104	105
106	107	108	109	110	111	112

MISSOURI PACIFIC R. R.

# HAZELTON

T. 34 S., R. 10 W.

Scale 400 ft. to 1 inch.

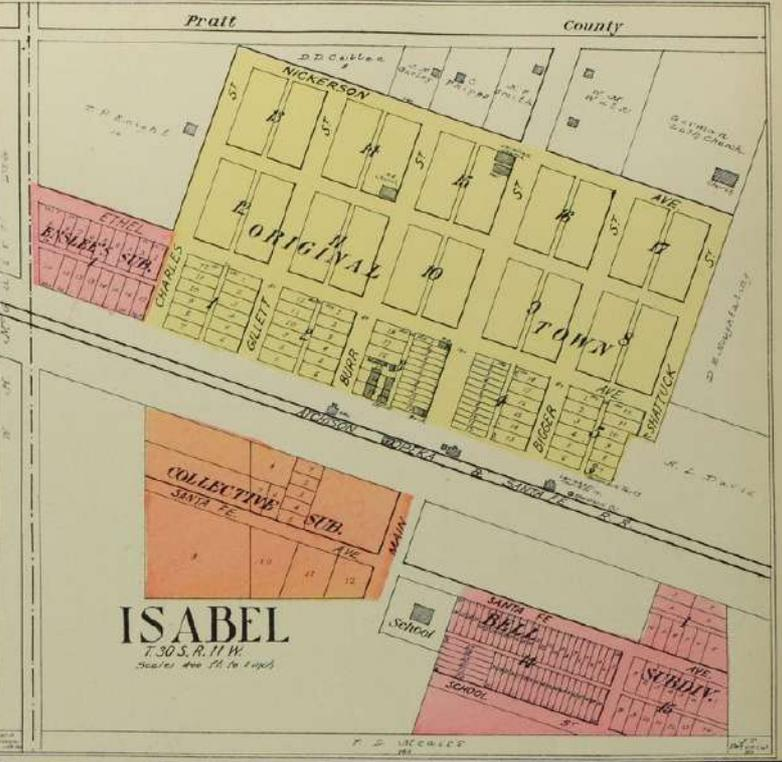
J. E. C. (unreadable)

J. P. W. (unreadable)

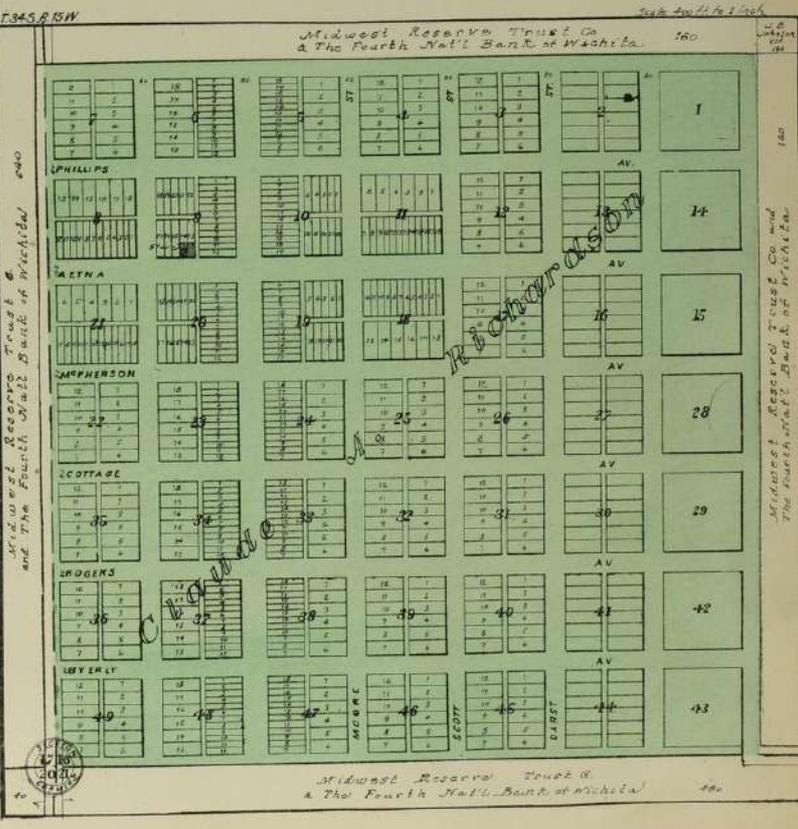
80

100

A. S. W. A. S. W. A. S. W.

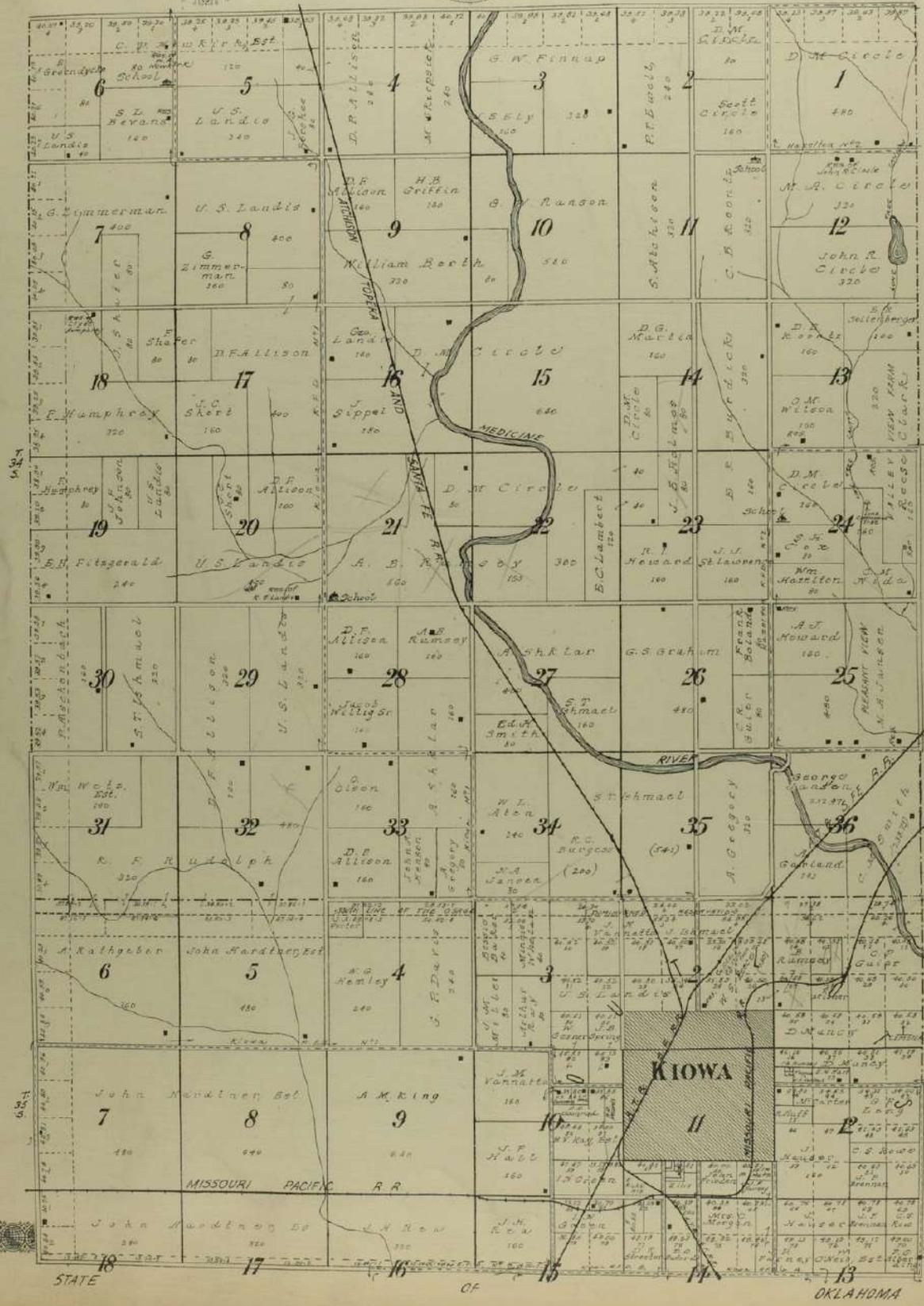


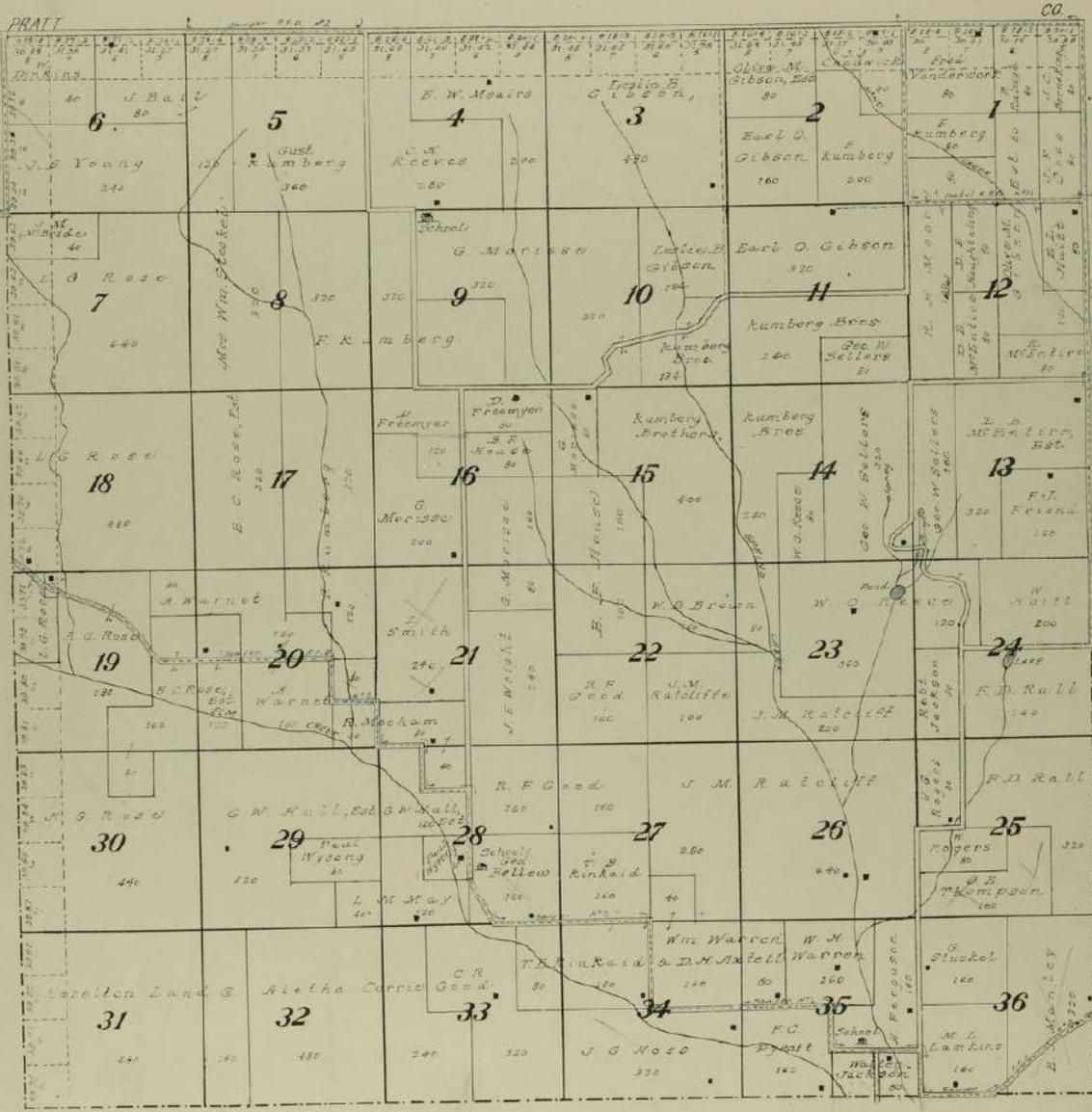
# AETNA



Midwest Reserve Trust Co & The Fourth Nat'l Bank of Wichita

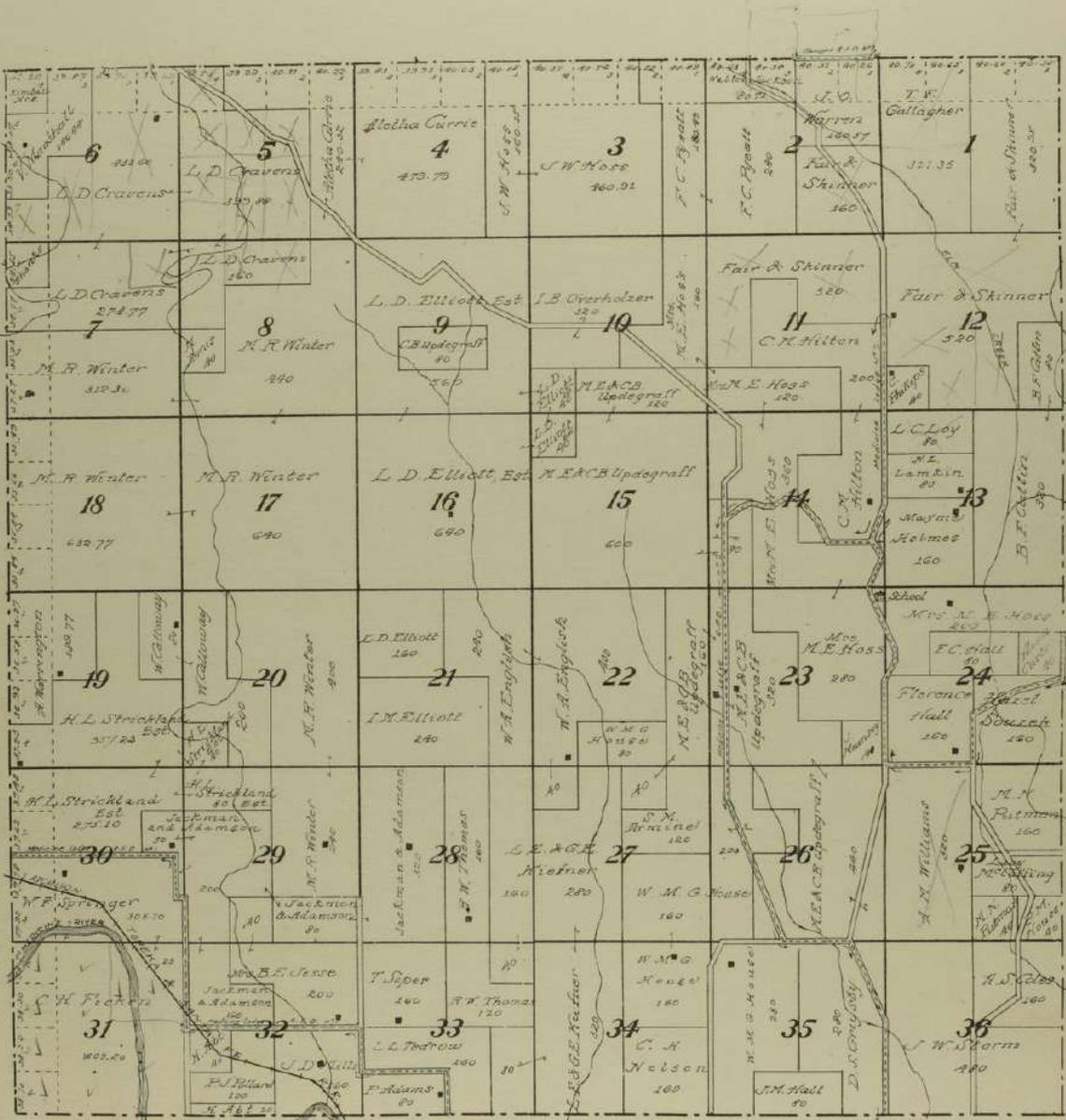

  
**MAP OF**
  
**TOWNSHIP 34 S., RANGE 11 W. and**
  
**FRACTIONAL TOWNSHIP 35 S., RANGE 11 W.**
  
 OF THE 6th P. M.      Scale 1 1/4 inches to 1 mile





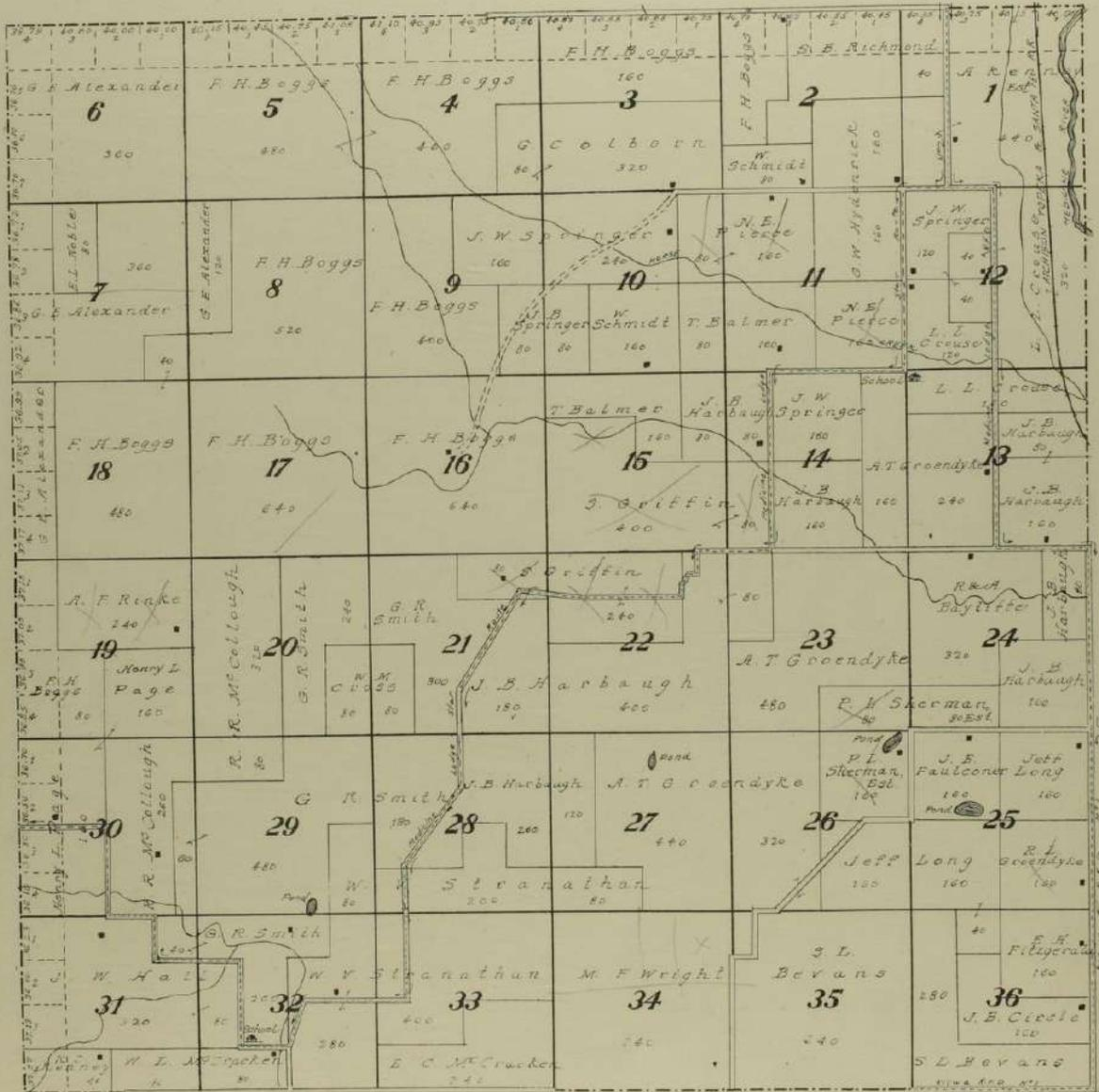

  
**MAP OF**
  
**TOWNSHIP 31 S., RANGE 12 W.**
  
 OF THE 6th P. M.

Scale 1 1/4 inches to 1 mile





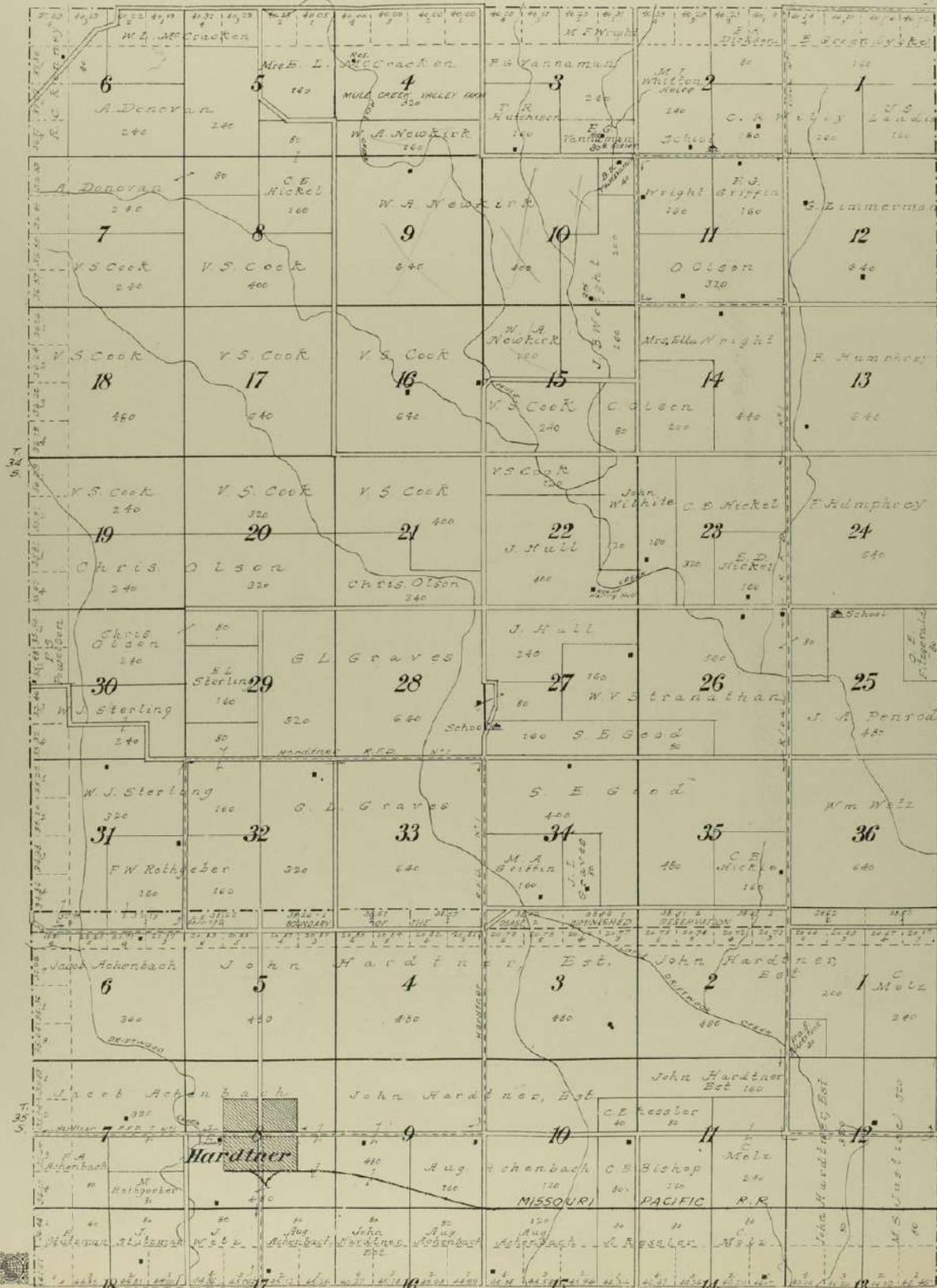
MAP OF  
TOWNSHIP 33 S., RANGE 12 W.  
OF THE 6th P. M.  
Scale 1 3/4 inches to 1 mile





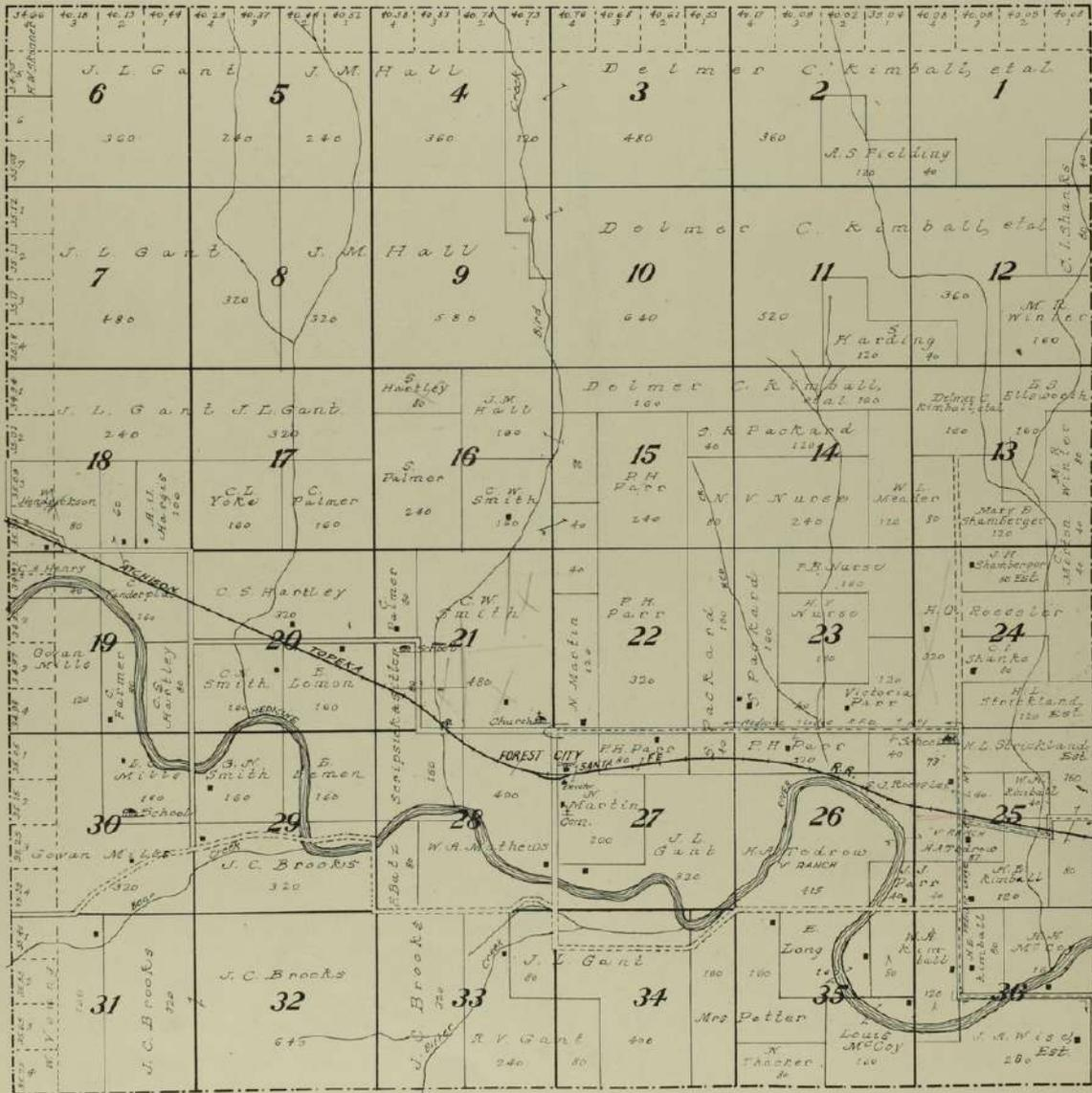
MAP OF  
TOWNSHIP 34 S., RANGE 12 W. and  
FRACTIONAL TOWNSHIP 35 S., RANGE 12 W.


OF THE 6th P. M. Scale 1 1/4 inches to 1 mile

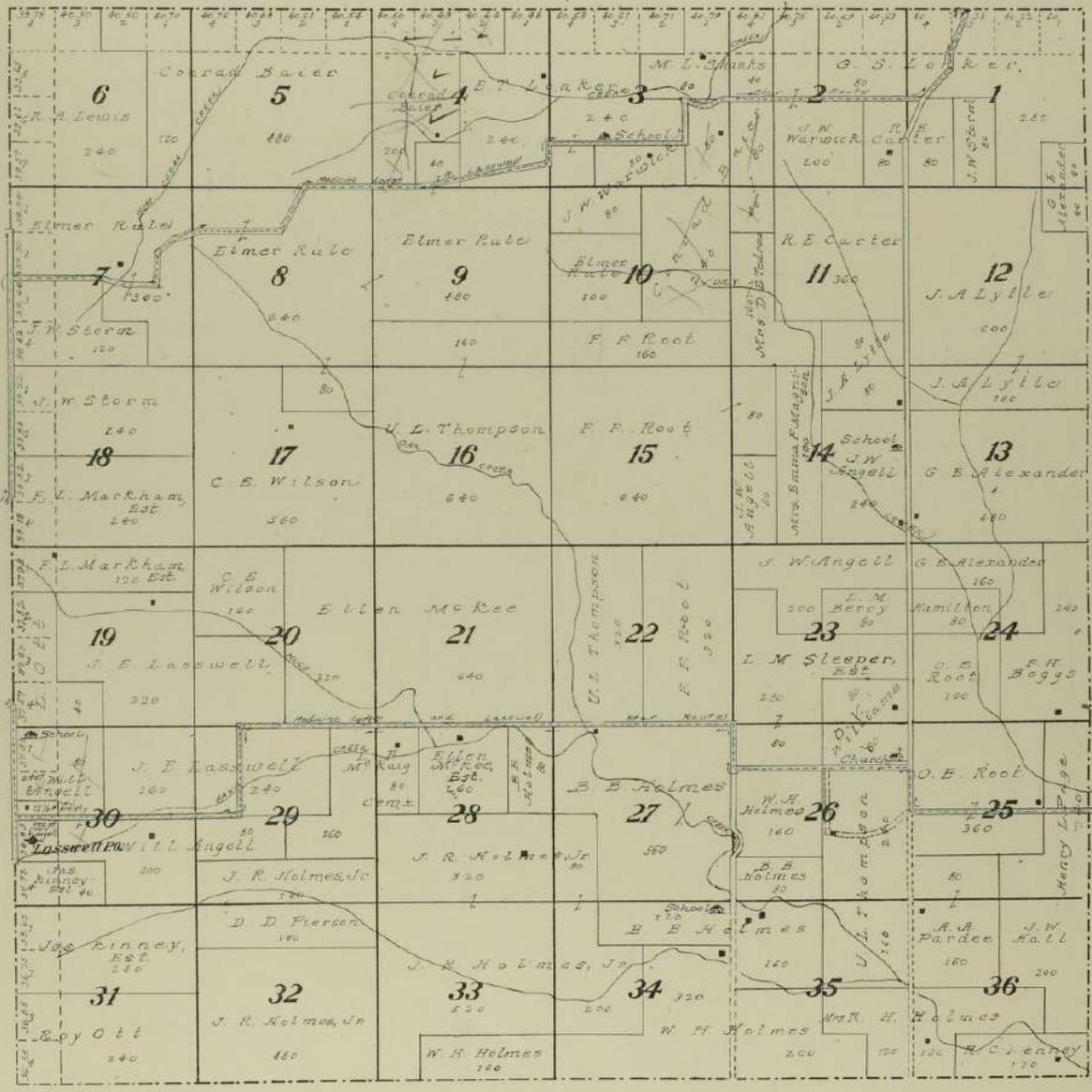





Scale 1 1/4 inches to 1 mile





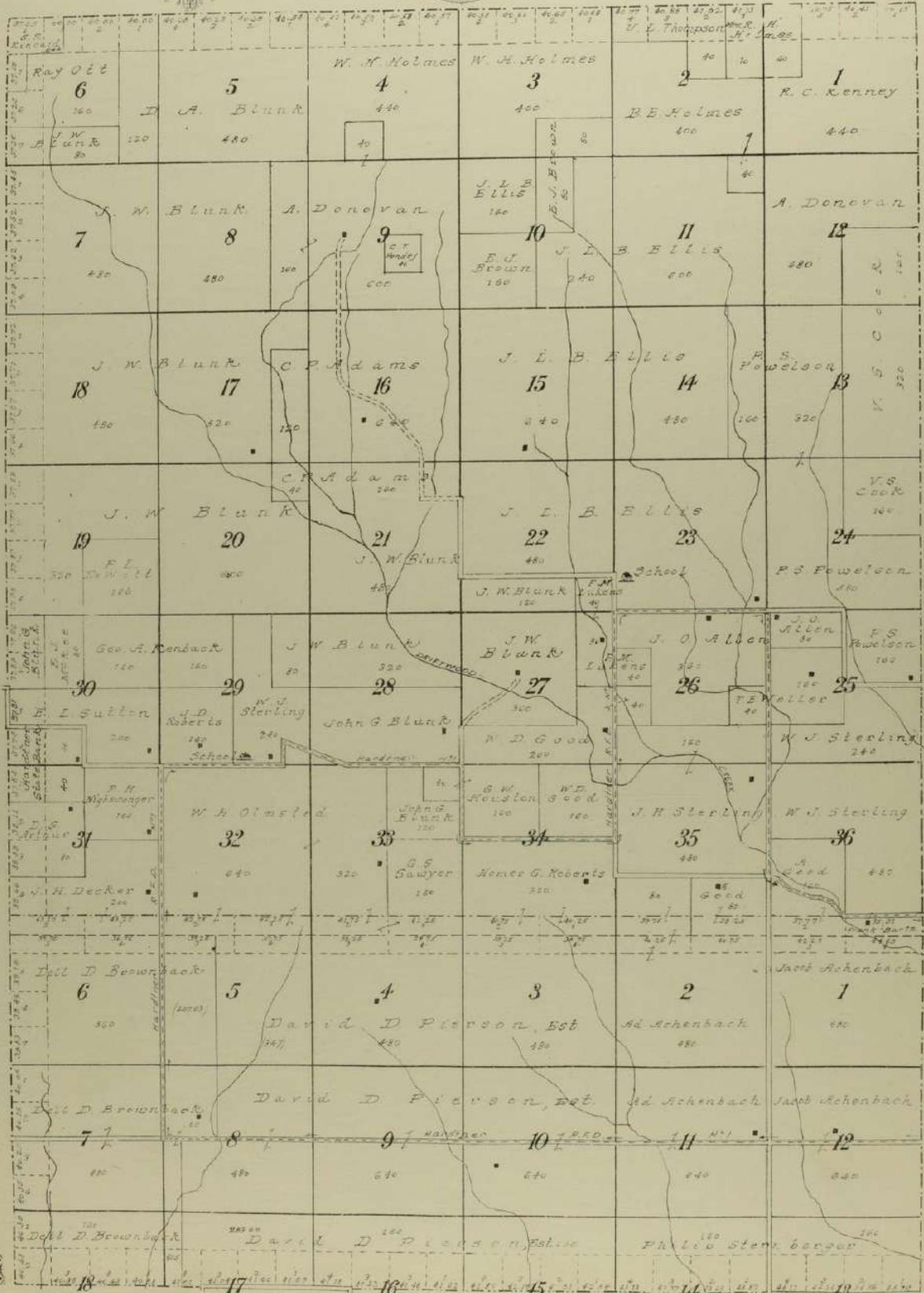


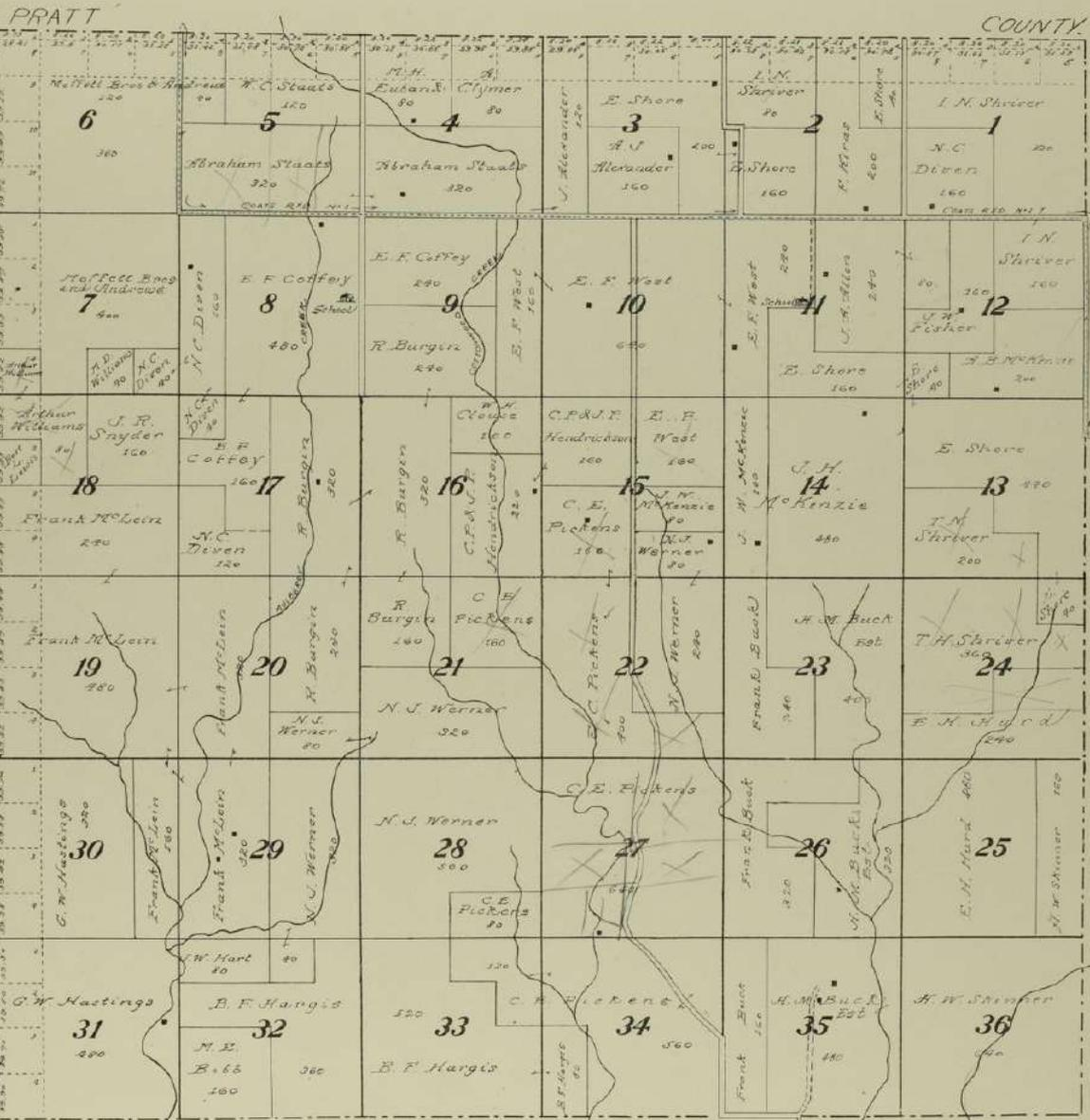


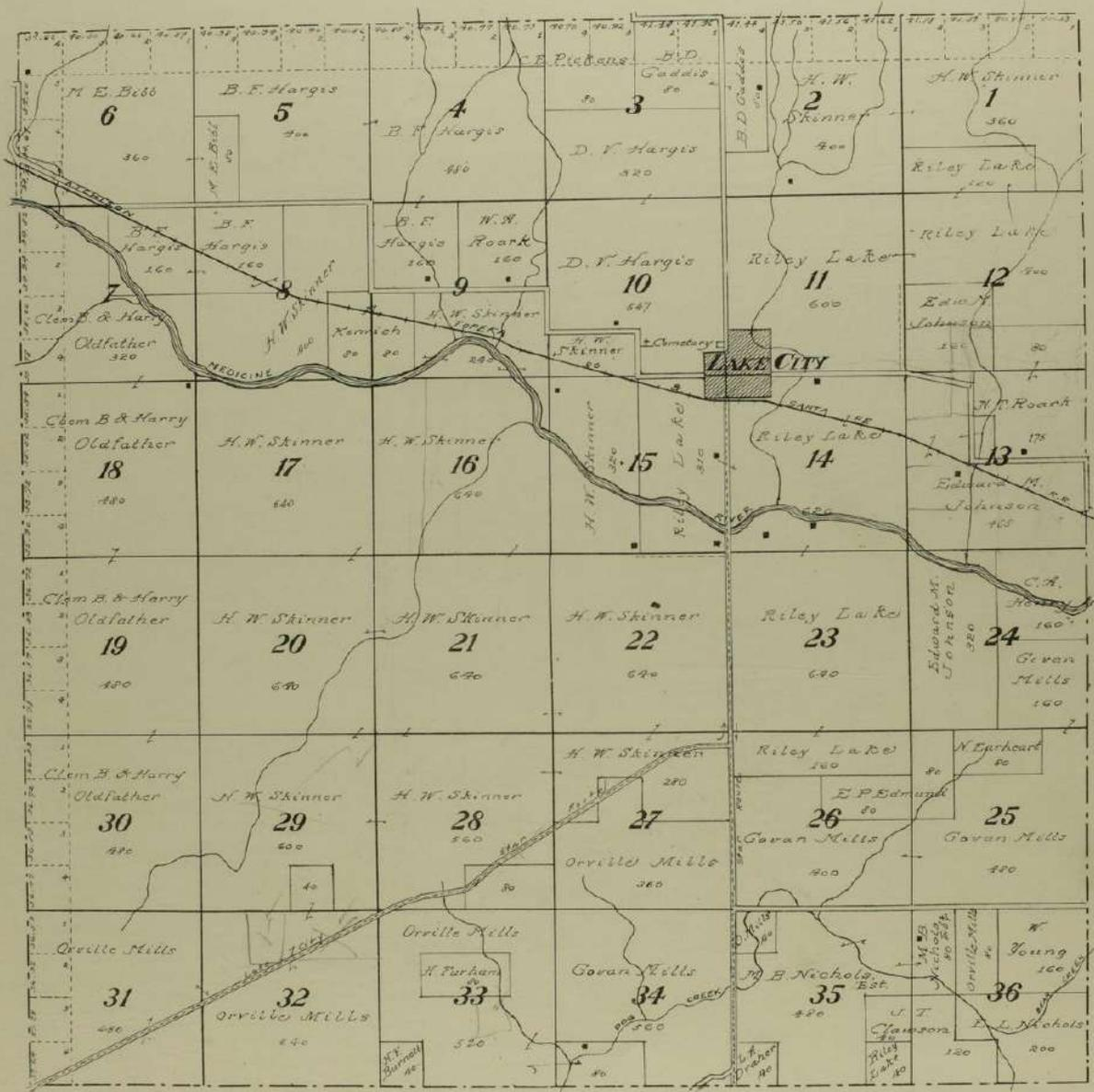
# MAP OF TOWNSHIP 34 S., RANGE 13 W. and FRACTIONAL TOWNSHIP 35 S., RANGE 13 W.

OF THE 6th P. M.

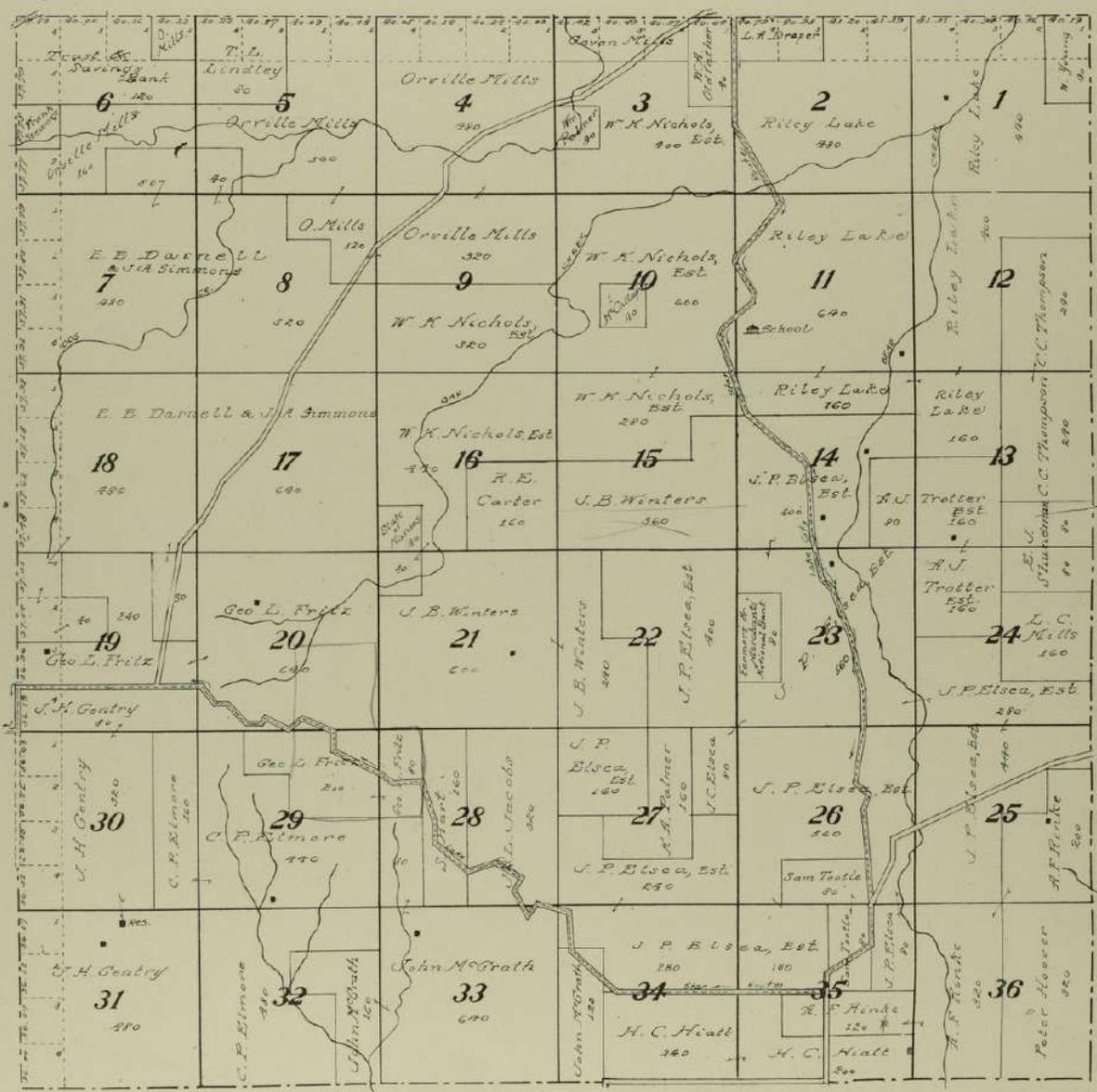
Scale 1 1/4 inches to 1 mile

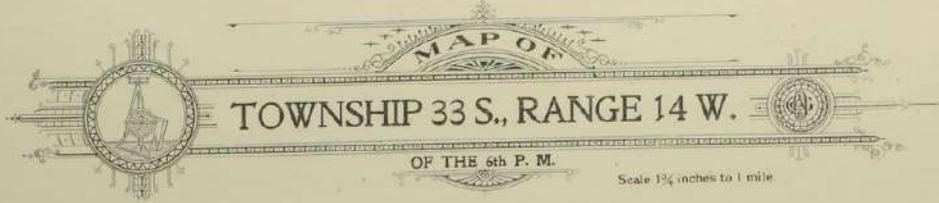




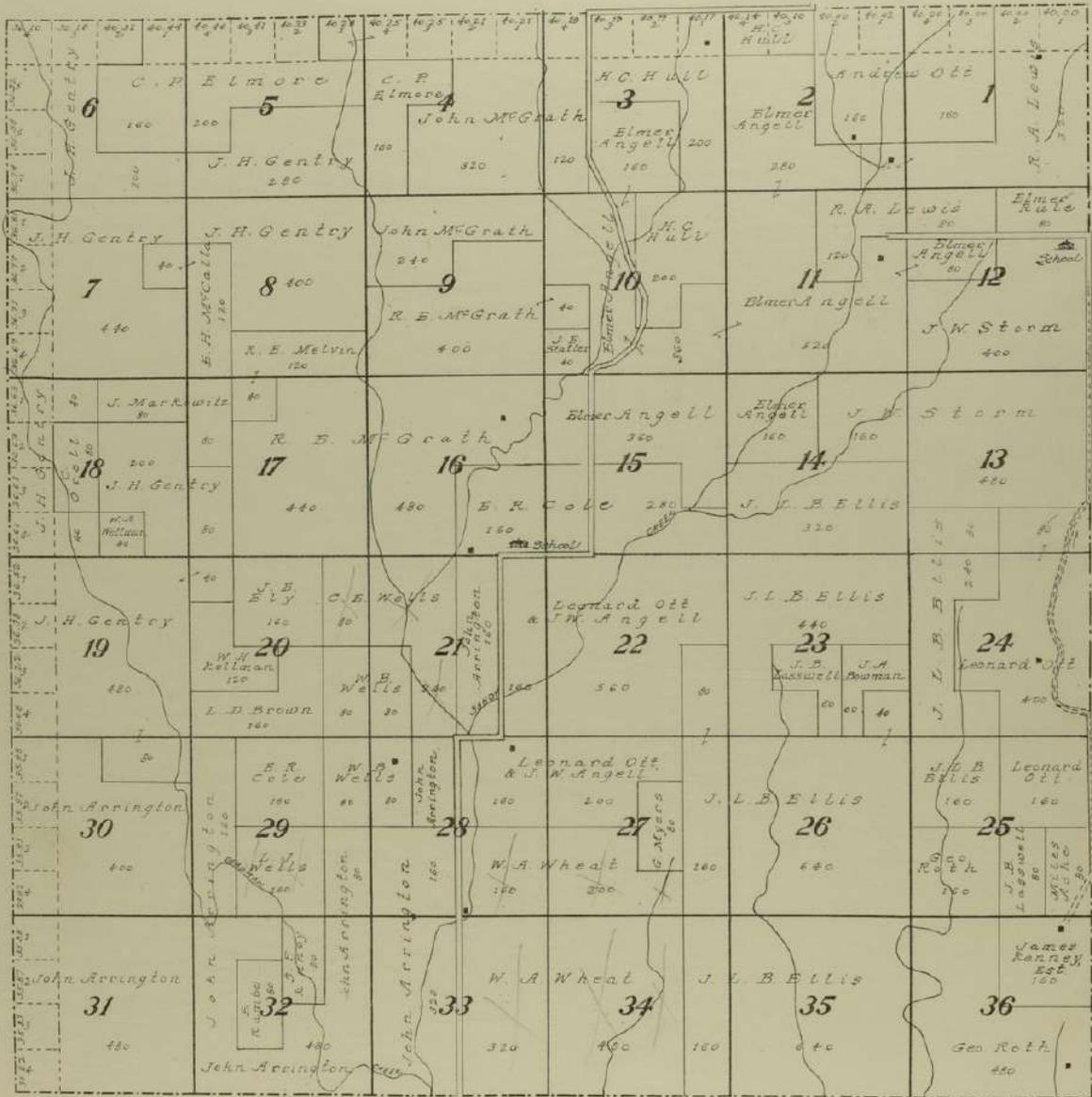



MAP OF  
TOWNSHIP 32 S., RANGE 14 W.  
OF THE 6th P. M.  
Scale 1 3/4 inches to 1 mile




  
**MAP OF**
  
**TOWNSHIP 33 S., RANGE 14 W.**
  
 OF THE 6th P. M.

Scale 1 1/4 inches to 1 mile

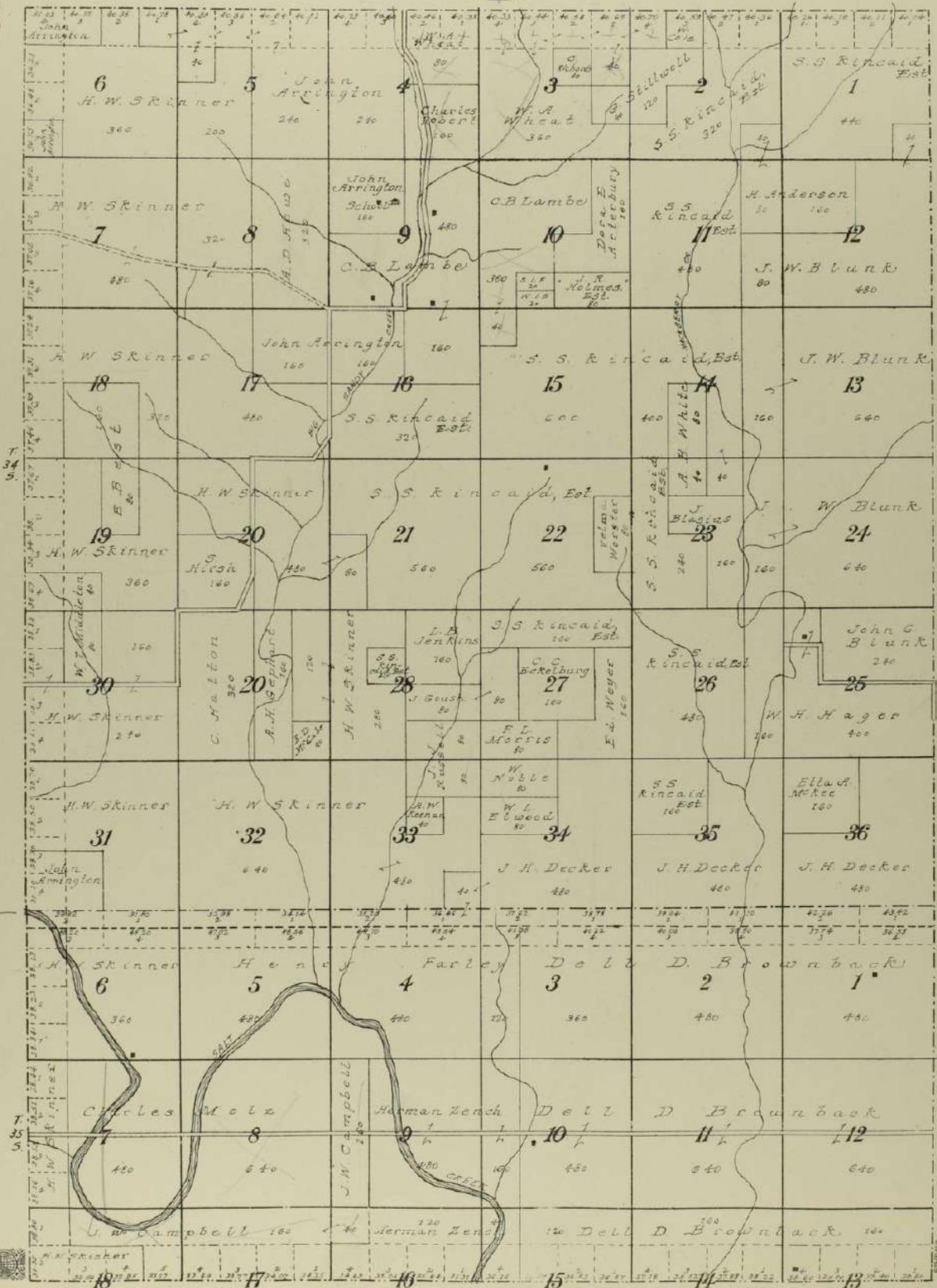




**MAP OF**  
**TOWNSHIP 34 S., RANGE 14 W. and**  
**FRACTIONAL TOWNSHIP 35 S., RANGE 14 W.**

OF THE 6th P. M.

Scale 1 3/4 inches to 1 mile



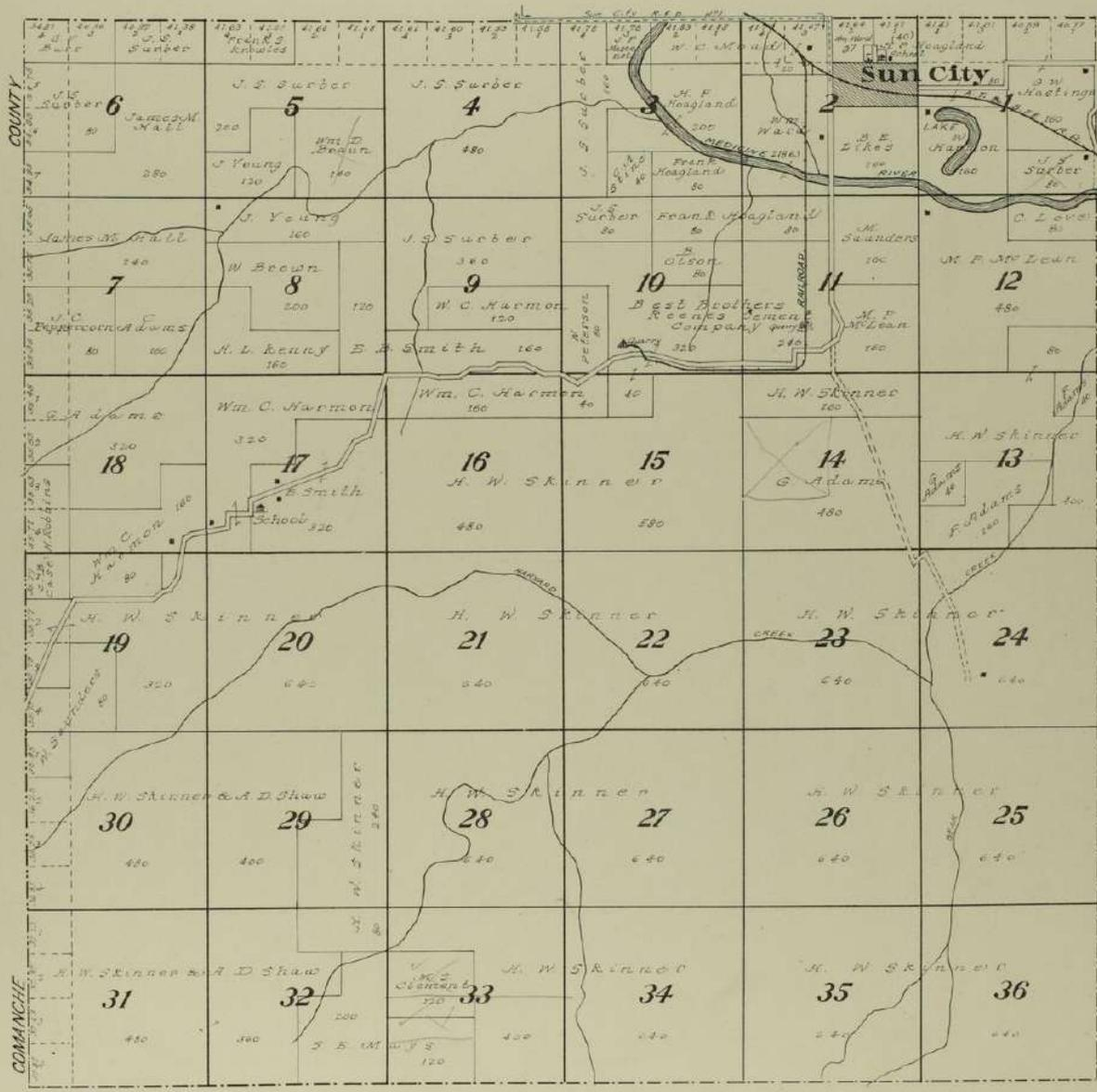
T  
34  
S.

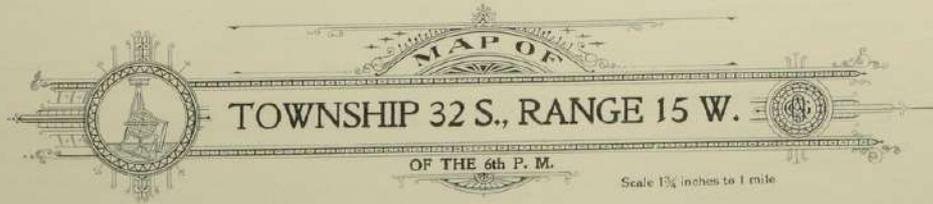
T  
35  
S.

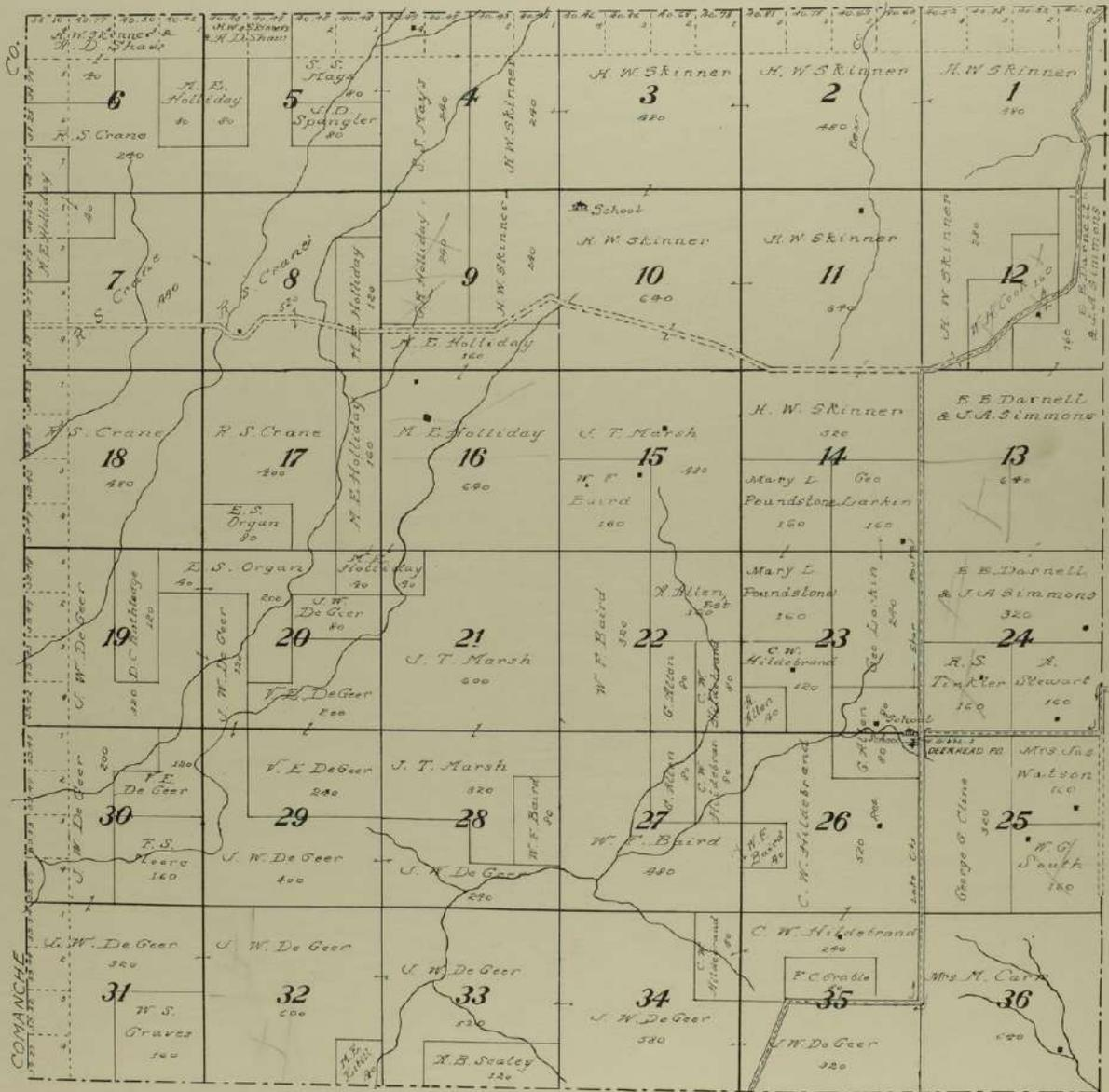
35



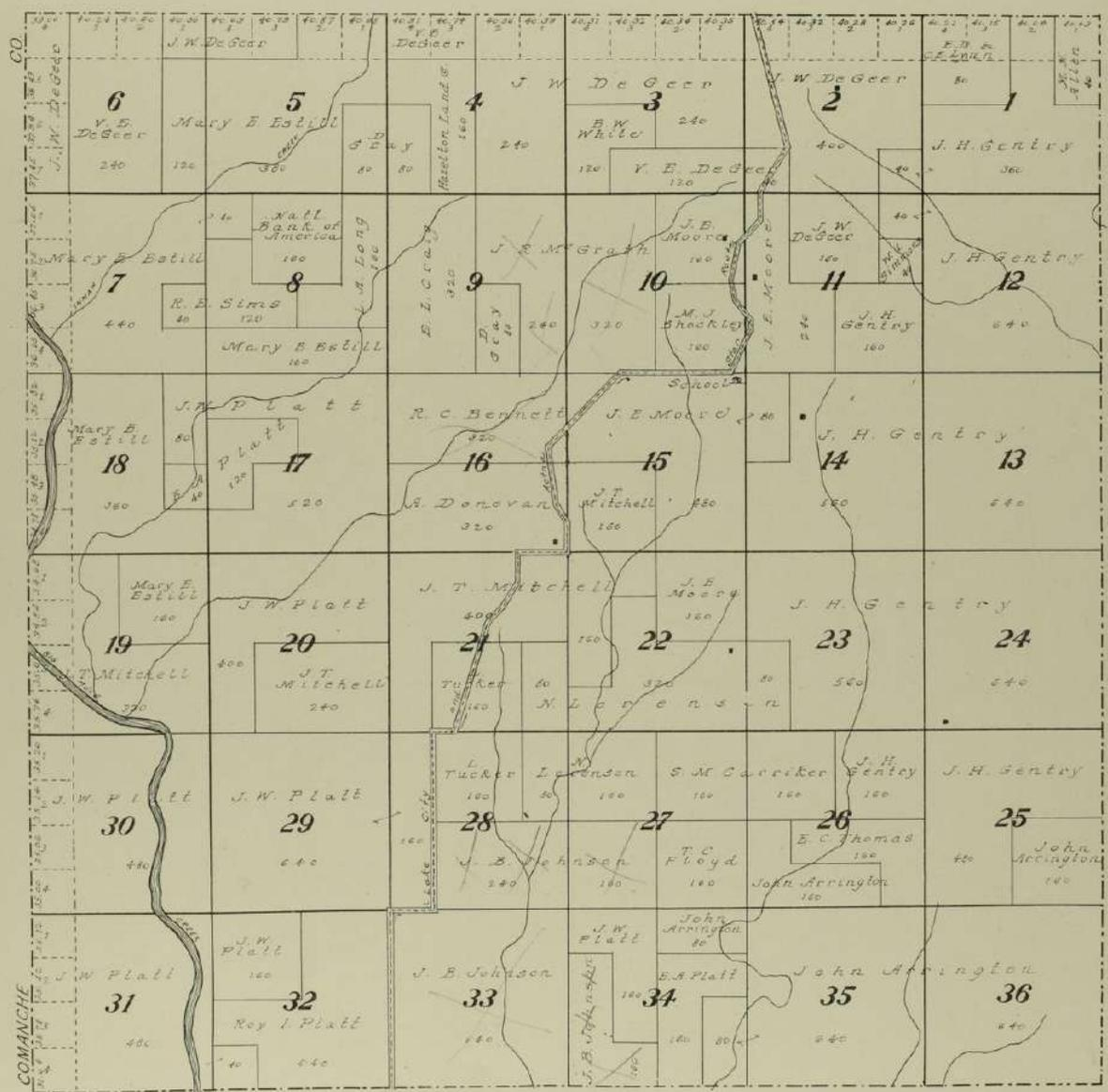

  
**MAP OF**  
**TOWNSHIP 31 S., RANGE 15 W.**  
**OF THE 6th P. M.**  
 Scale 1/4 inches to 1 mile





  
**MAP OF**  
**TOWNSHIP 32 S., RANGE 15 W.**  
 OF THE 6th P. M.  
 Scale 1 1/4 inches to 1 mile




  
**MAP OF**  
**TOWNSHIP 33 S., RANGE 15 W.**  
**OF THE 6th P. M.**  
 Scale 1 3/4 inches to 1 mile




  
**MAP OF**
  
**TOWNSHIP 34 S., RANGE 15 W. and**
  
**FRACTIONAL TOWNSHIP 35 S., RANGE 15 W.**
  
**OF THE 6th P. M.**
  
 Scale 1 3/4 inches to 1 mile

