




Wm. H. Stockmanton  
COUNTY CLERK.



R. H. Adair  
CLERK OF DISTRICT COURT.



H. C. Bowgill  
TREASURER.



Burton L. Kingbury  
PROBATE JUDGE.




Wm. H. Deane  
REGISTER OF DEEDS.



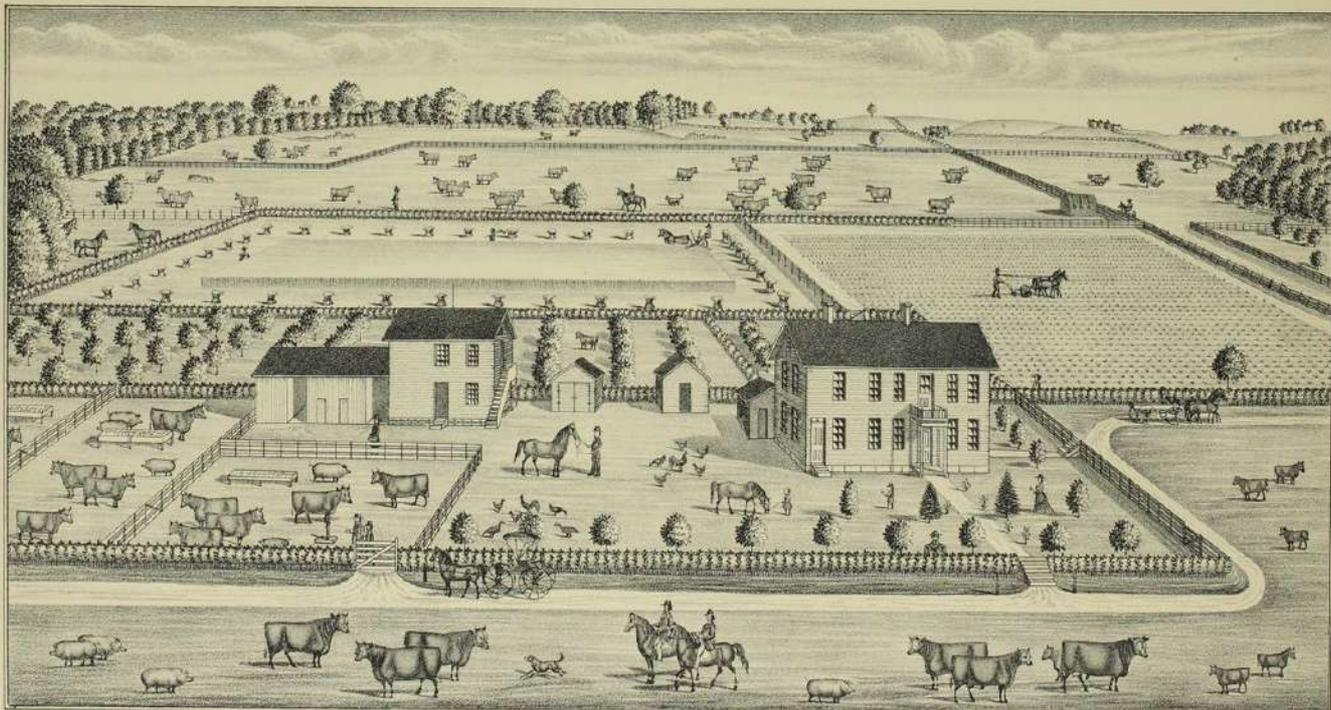
Charles B. Graves  
COUNTY ATTORNEY.




DeLoe Miller  
SHERIFF.




FARM RESIDENCE OF JAMES H. BEARD, 2 MILES EAST OF LE ROY & 5 MILES NORTH OF NEOSHO FALLS.  
COFFEY CO. KANSAS



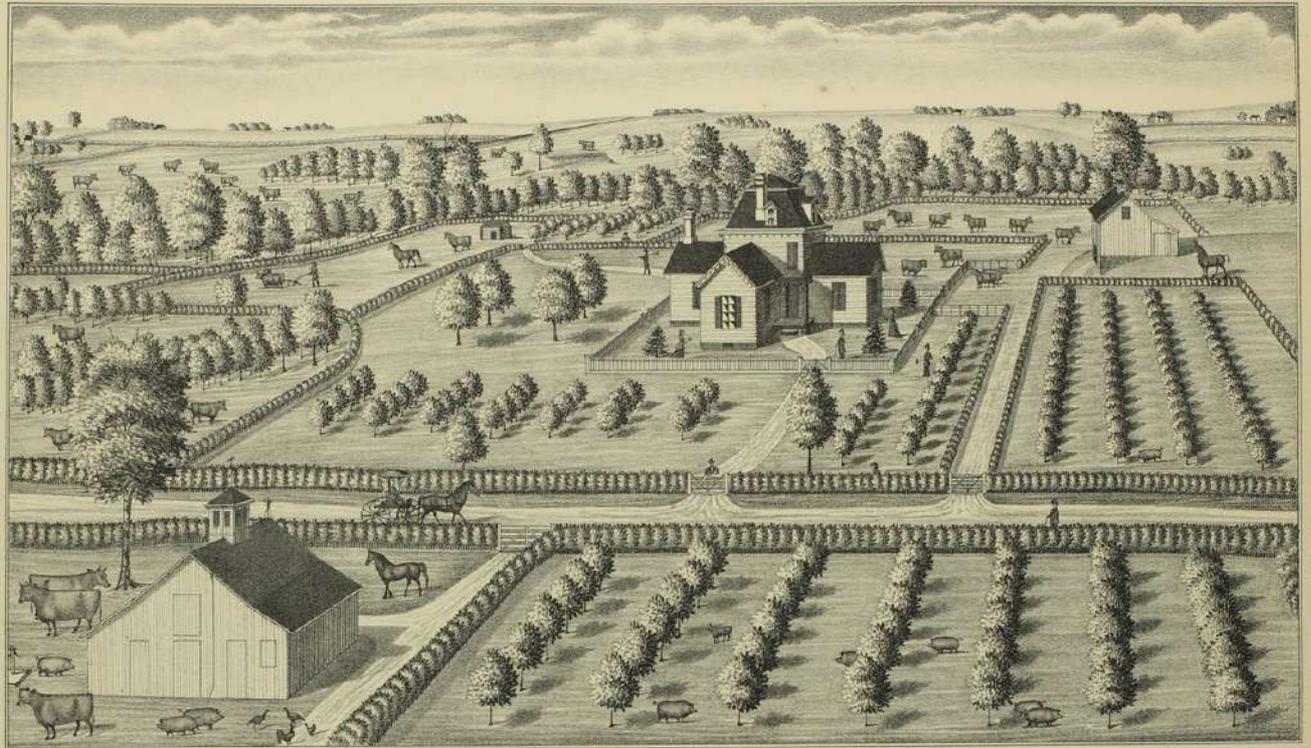
FARM RESIDENCE OF T. L. HORRELL 1/2 MILE FROM STRAWN STATION, COFFEY CO. KANSAS.  
SETTLED IN 1857.



**STOCK FARM**  
 FARM RESIDENCE OF JOHN ELLIOTT, 12 MILES SOUTH EAST OF PAOLA, MIAMI TWP. MIAMI CO. KAS.  
 TP. 18 SEC. 1 R. 24 EAST. FARM CONTAINING 1251 A.



**STOCK FARM**  
 RESIDENCE OF J.S. BATES 3 MILES SOUTH OF PAOLA ON M.R. FT.S. & G.R.R. VALLEY TWP. MIAMI CO. KAS.  
 TP. 17 SEC. 33 R. 23 EAST. FARM CONTAINING 900 ACRES




STOCK FARM

FARM RES. of D.F.HALL 12 MILES N.W OF FT SCOTT MILL CREEK TP. BOURBON CO. KANSAS SETTLED IN 1859  
TP 26 SEC. 2 R. 23 FARM CONTAINING 700 A.




STOCK FARM


FARM RES OF J.M.DAVIS 6 1/2 MILES NORTH WEST OF XENIA, FRANKLIN TP. BOURBON CO. KANSAS, SETTLED IN 1866  
TP. 23 R. 21 SECS 23, 24, & 25 FARM CONTAINING 650 A.



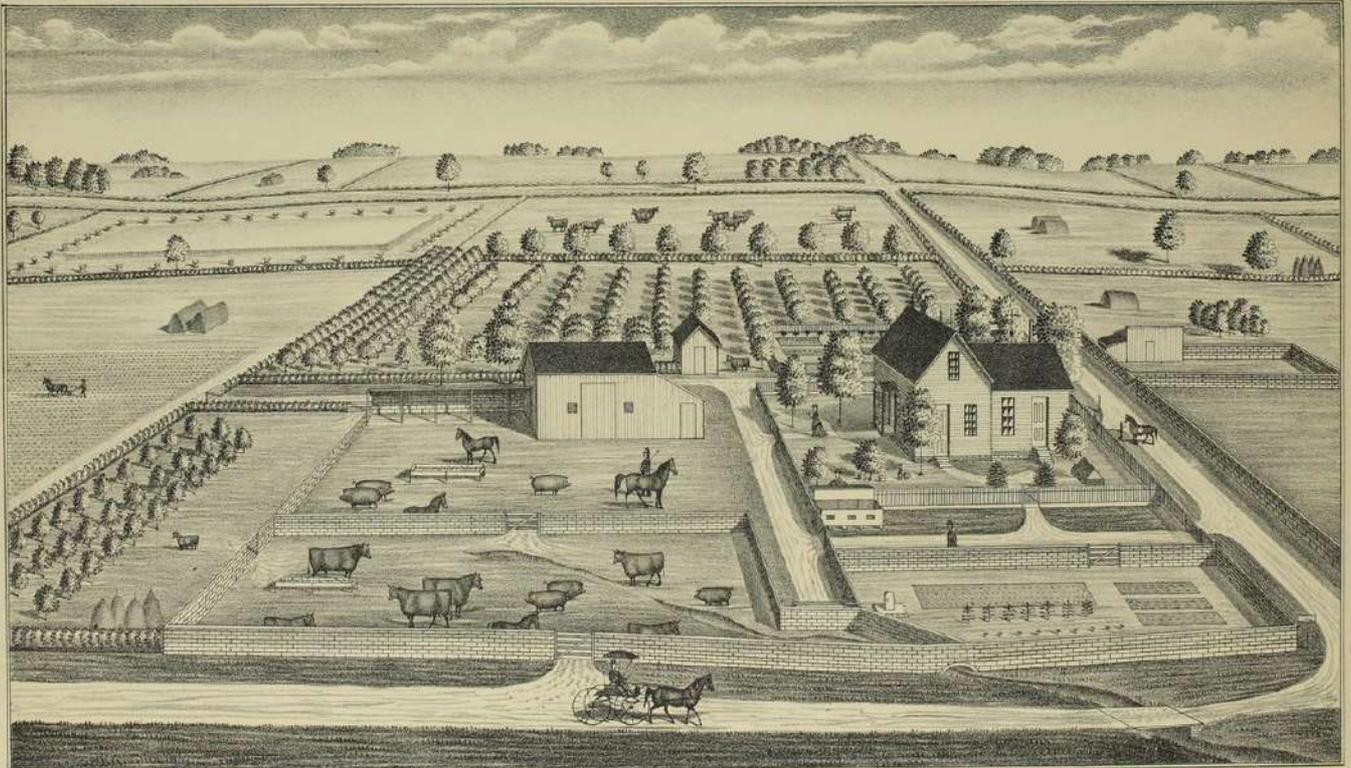
FARM RESIDENCE OF S. E. CONNER, 16 MILES SOUTH EAST OF PAOLA, MIAMI TWP. MIAMI CO. KANSAS.  
 T. P. 18, SEC. 36, R. 24 EAST FARM CONTAINING 162 ACRES.



ELM GROVE FARM  
 RESIDENCE OF E. W. ROBINSON, TWO MILES NORTH OF PAOLA, MIAMI CO. KANSAS.  
 T. P. 17, SEC. 14, R. 23 EAST.



← BATCHELOR'S RANCH →  
 FARM RESIDENCE OF STARK WILSON, 1½ MILES EAST OF XENIA, FRANKLIN TP. BOURBON CO. KANSAS.  
 TP. 23 SEC. 35 R. 22 FARM CONTAINING 200 A.



← STOCK FARM. →  
 FARM RESIDENCE OF C. MURROW, 5 MILES NORTH WEST OF XENIA, FRANKLIN TP. BOURBON CO. KANSAS.  
 TP. 23 SEC. 24 R. 21 FARM CONTAINING 204 A. SETTLED IN 1859