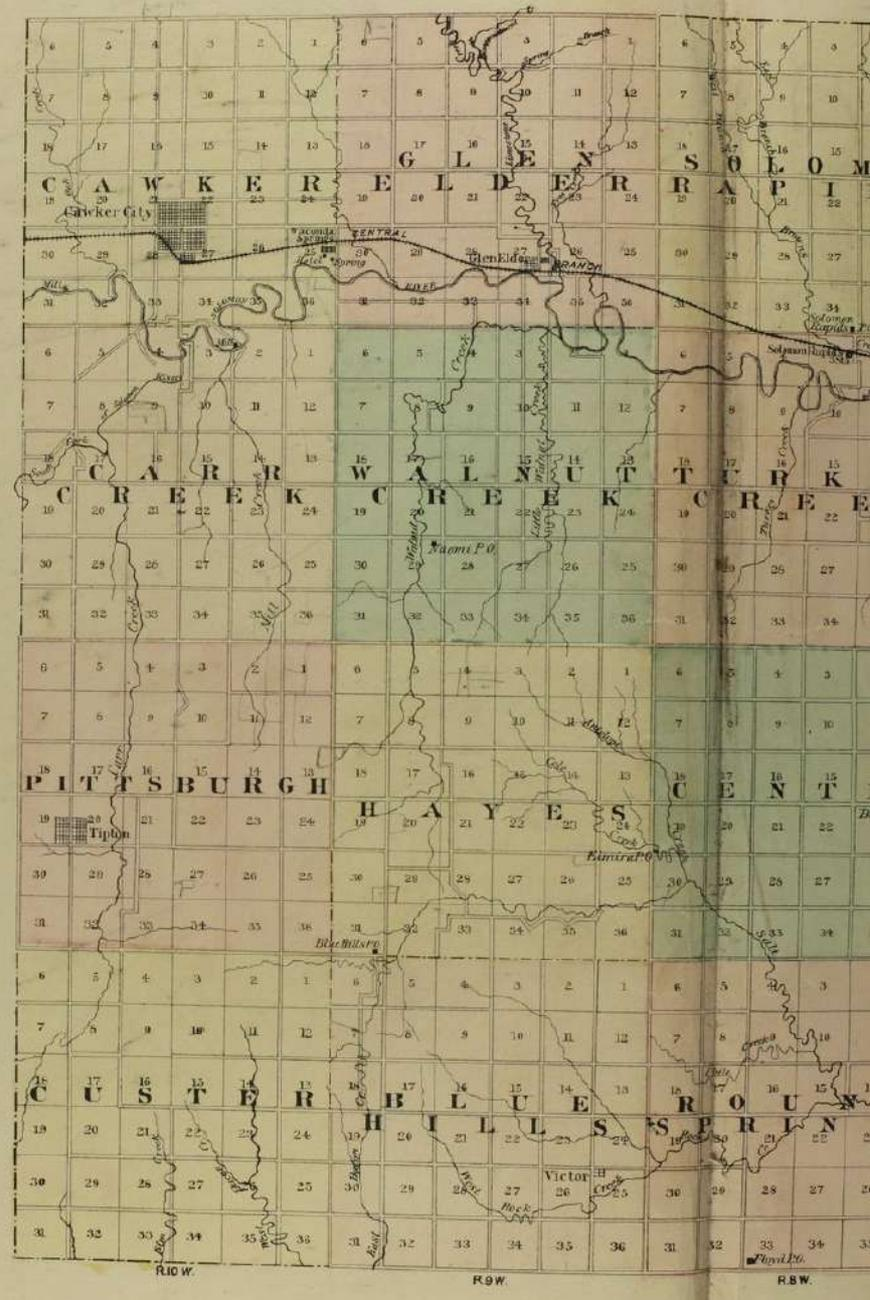


OUTLINE MAP OF

MITCHELL COUNTY

KANSAS





R6W.

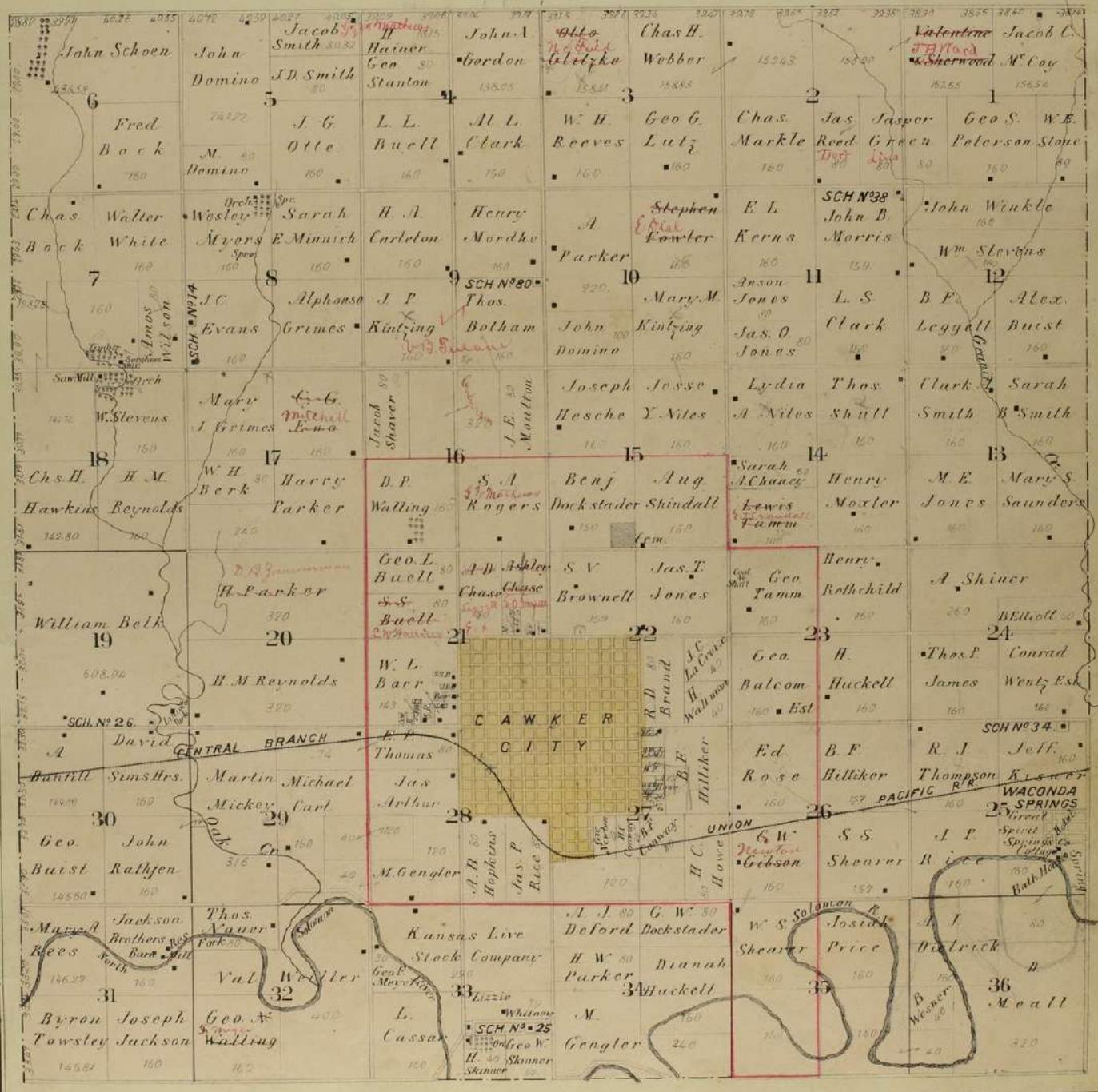
R7W.

H. R. Page & Co. Chicago 1865

R8W.

# MITCHELL COUNTY ATLAS CAWKER

Township 6 South Range 10 West of 6th Principal Meridian  
Scale 2 Inches to a Mile.

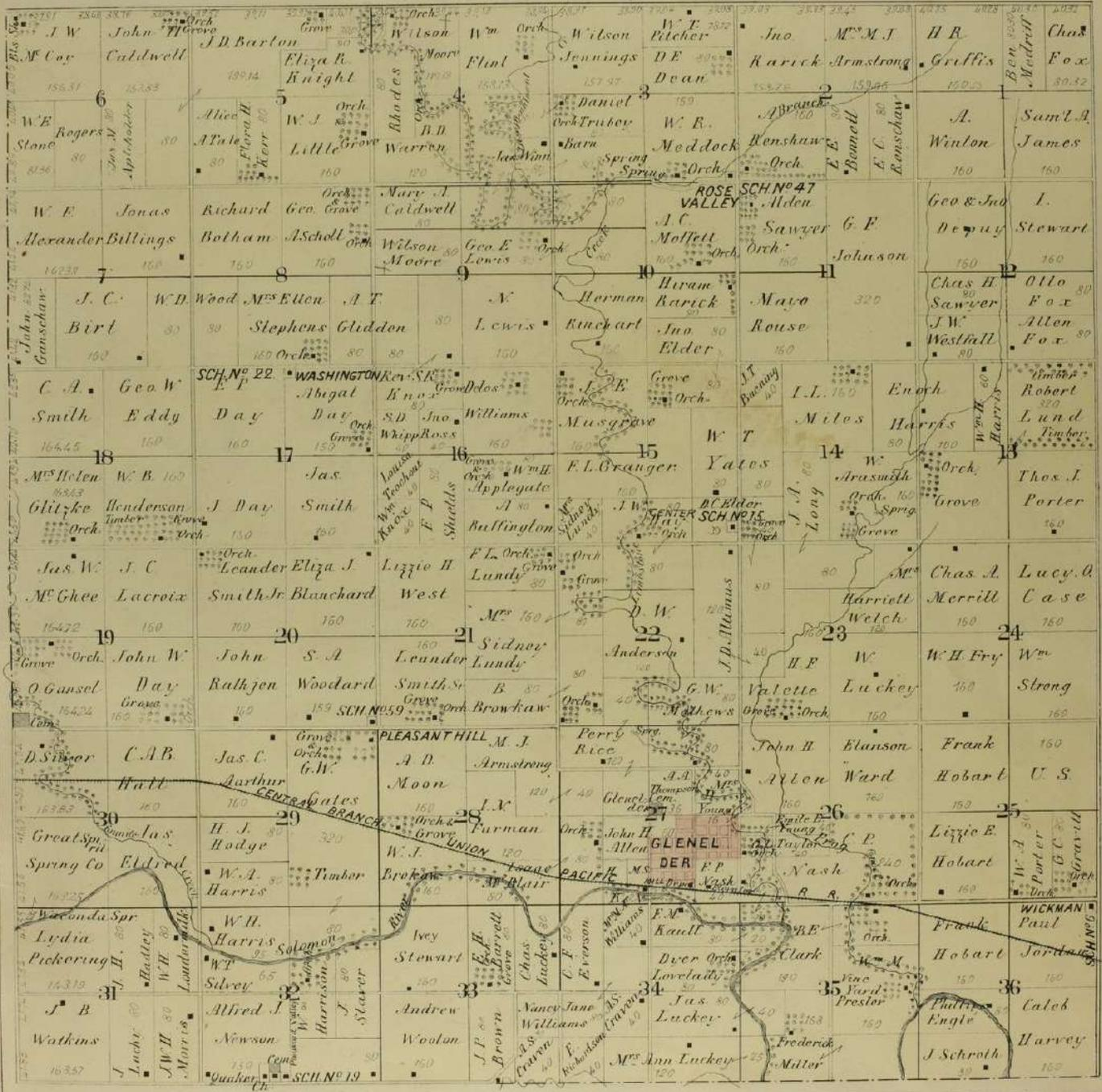


MITCHELL COUNTY ATLAS

GLEN ELDER

Township 6 South Range 9 West of 6th Principal Meridian

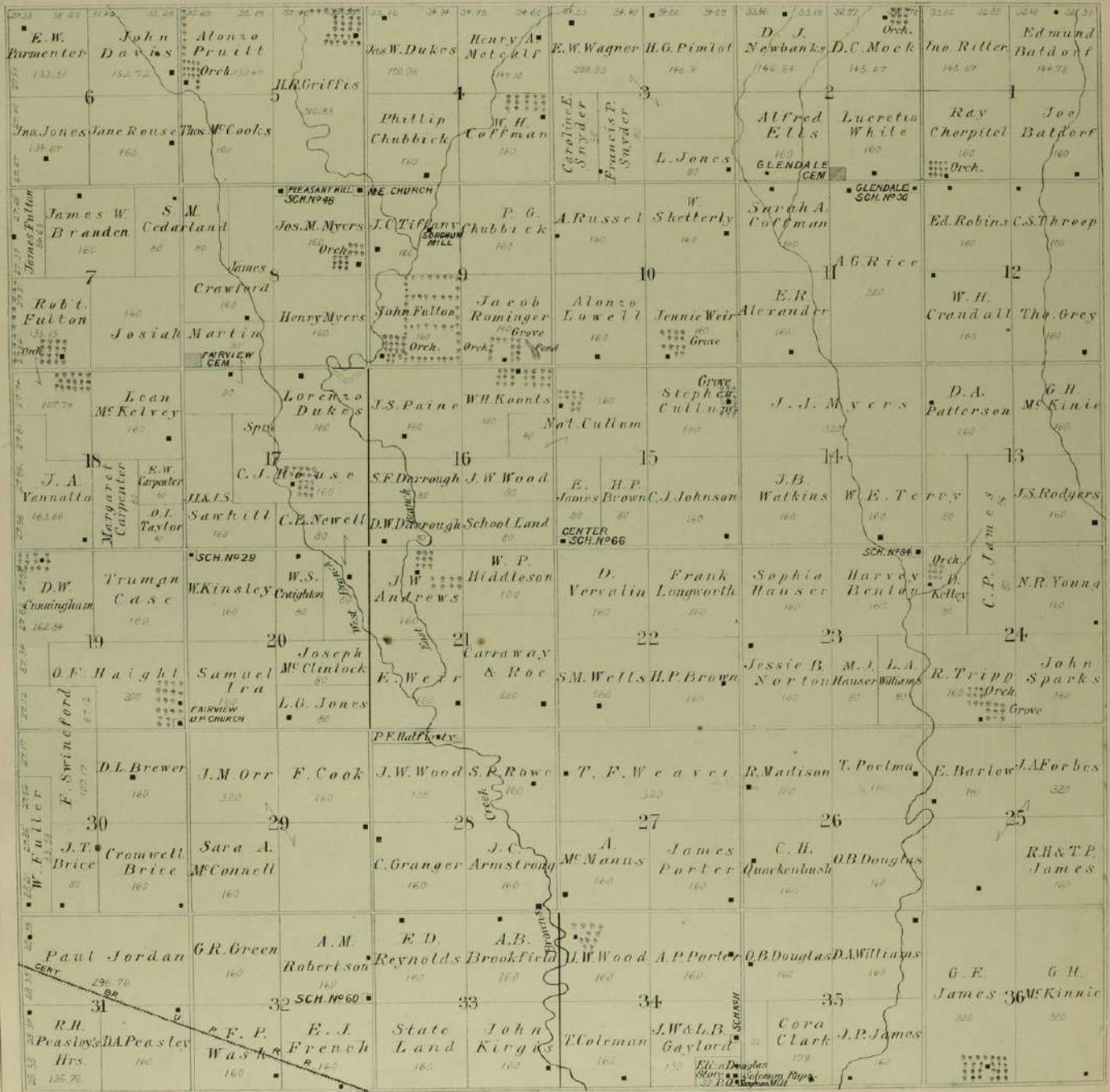
Scale 2 Inches to a Mile.



MITCHELL COUNTY ATLAS

SOLOMON RAPIDS

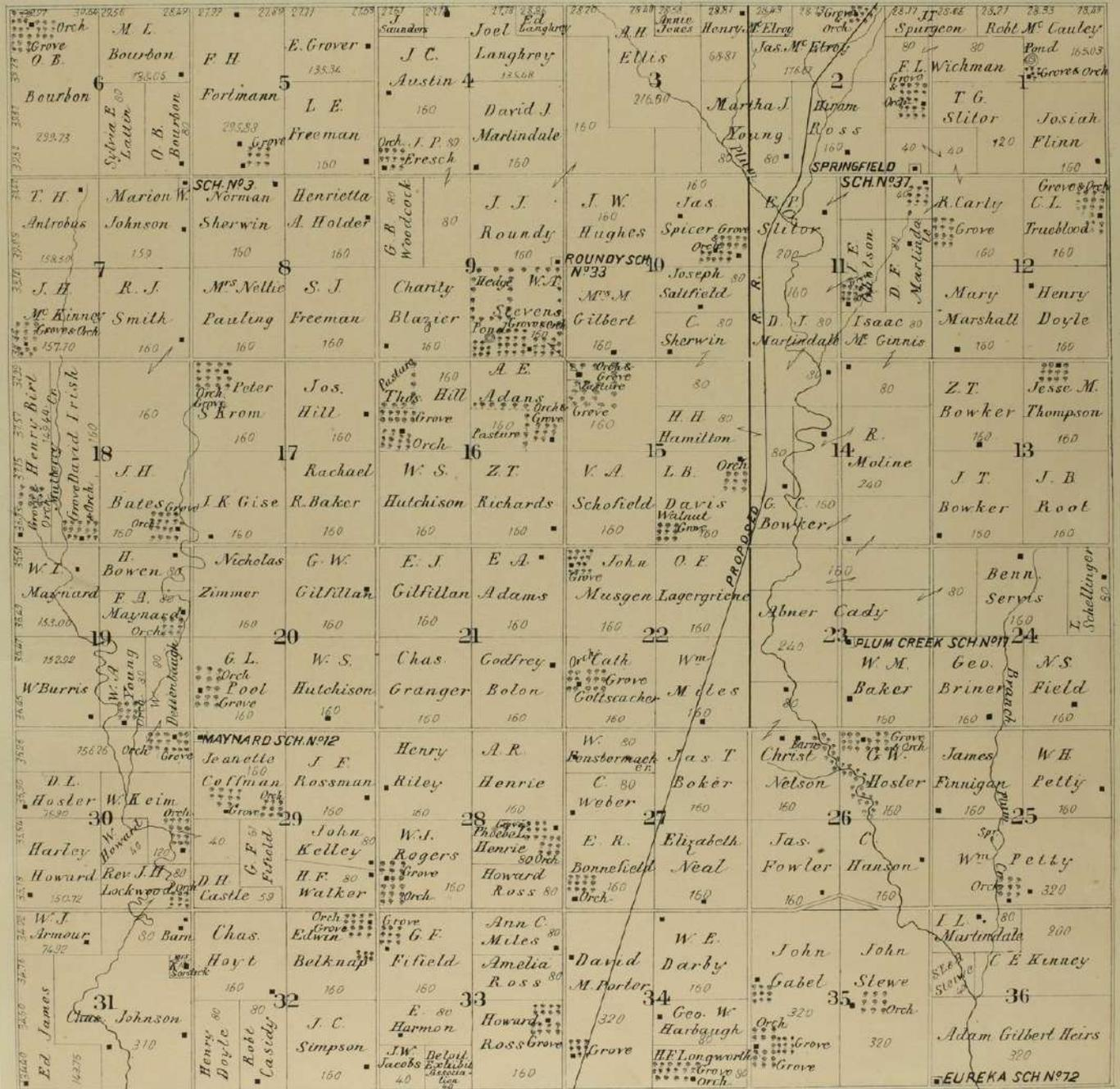
Township 6 South Range 8 West of 6th Principal Meridian  
Scale 2 inches to a Mile.



MITCHELL COUNTY ATLAS

PLUM CREEK

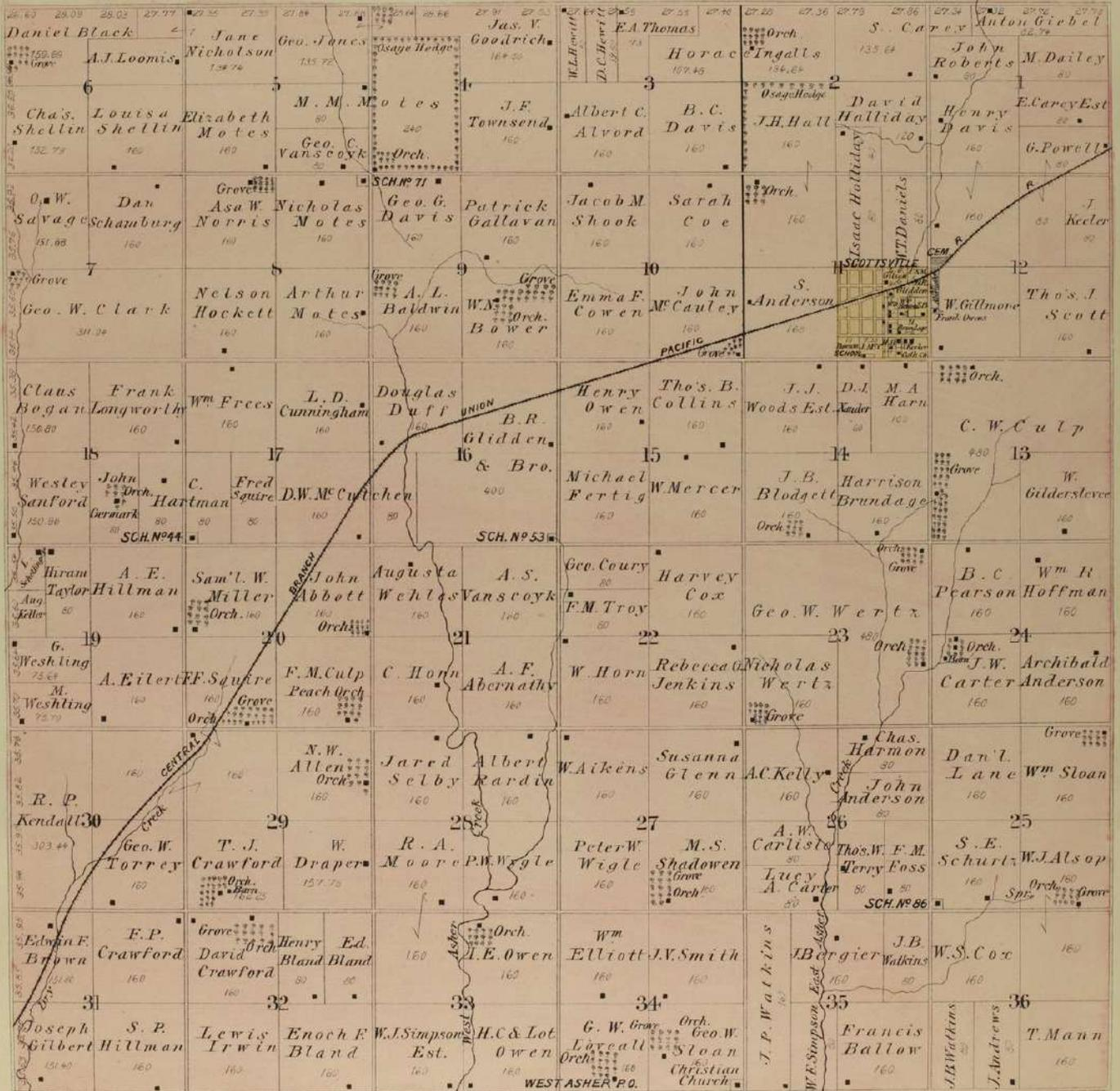
Township 6 South Range 7 West of 6th Principal Meridian  
Scale 2 Inches to a Mile.



MITCHELL COUNTY ATLAS

LULU

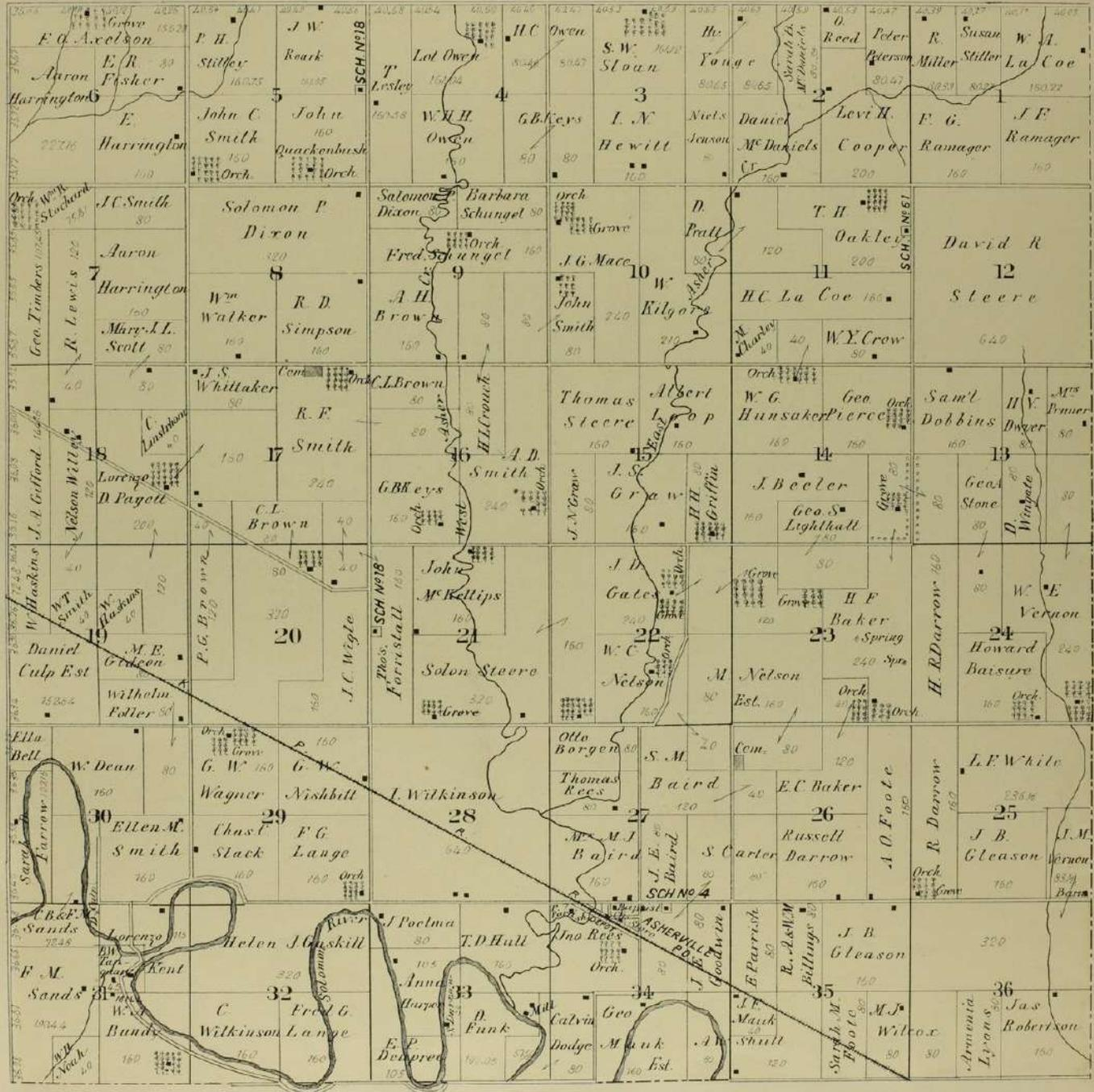
Township 6 South Range 6 West of 6th Principal Meridian  
Scale 2 Inches to a Mile.



MITCHELL COUNTY ATLAS

ASHERVILLE

Township 7 South Range 6, West of 6th Principal Meridian  
Scale 2 Inches to a Mile.

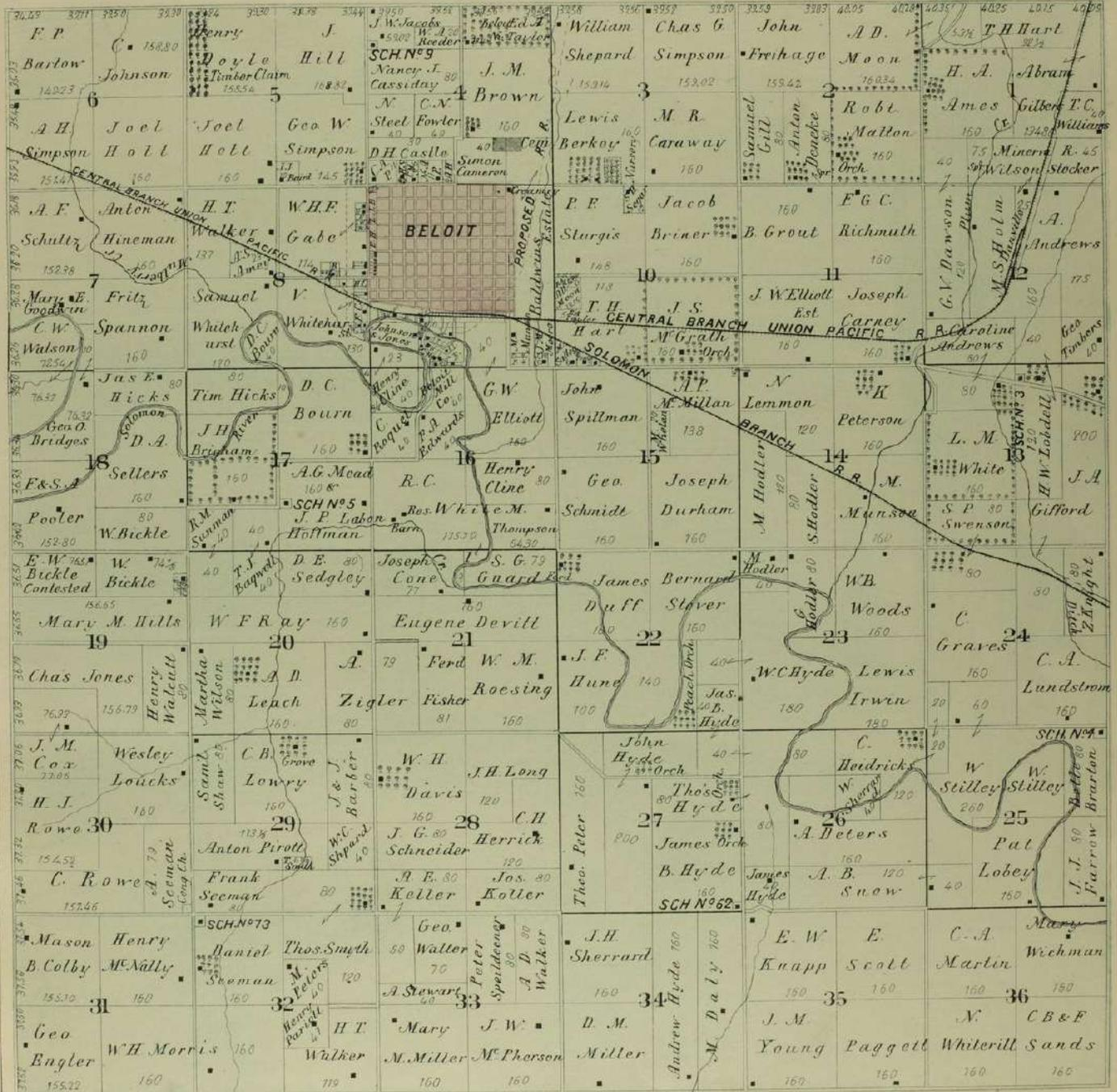




MITCHELL COUNTY ATLAS

BELOIT

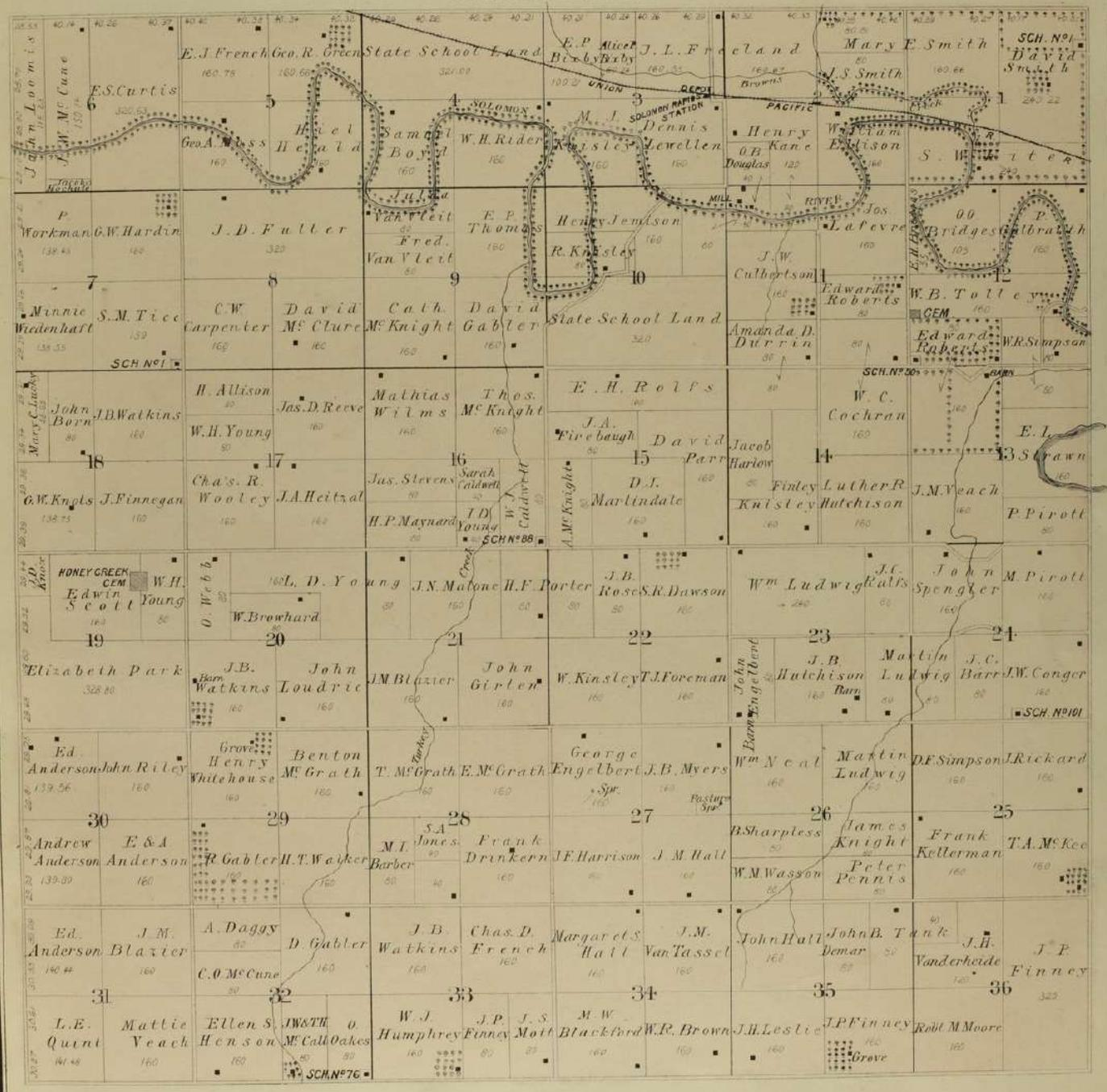
Township 7 South Range 7 West of 6th Principal Meridian  
Scale 2 Inches to a Mile.



# MITCHELL COUNTY ATLAS

## TURKEY CREEK

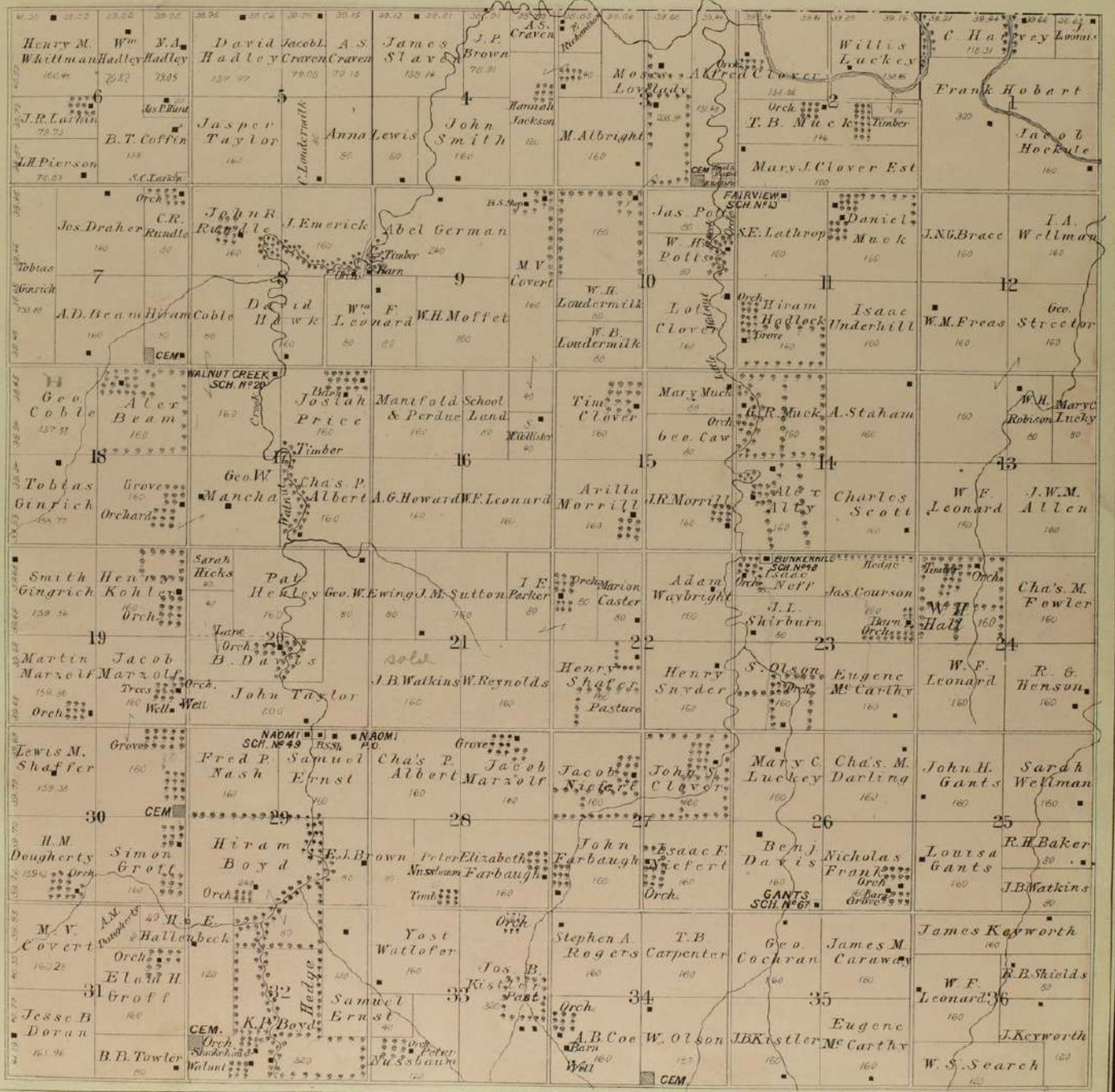
Township 7 South Range 8, West of 6<sup>th</sup> Principal Meridian  
Scale 2 Inches to a Mile.



# MITCHELL COUNTY ATLAS

## WALNUT CREEK

Township 7 South Range 9 West of 6th Principal Meridian  
Scale 2 Inches to a Mile.



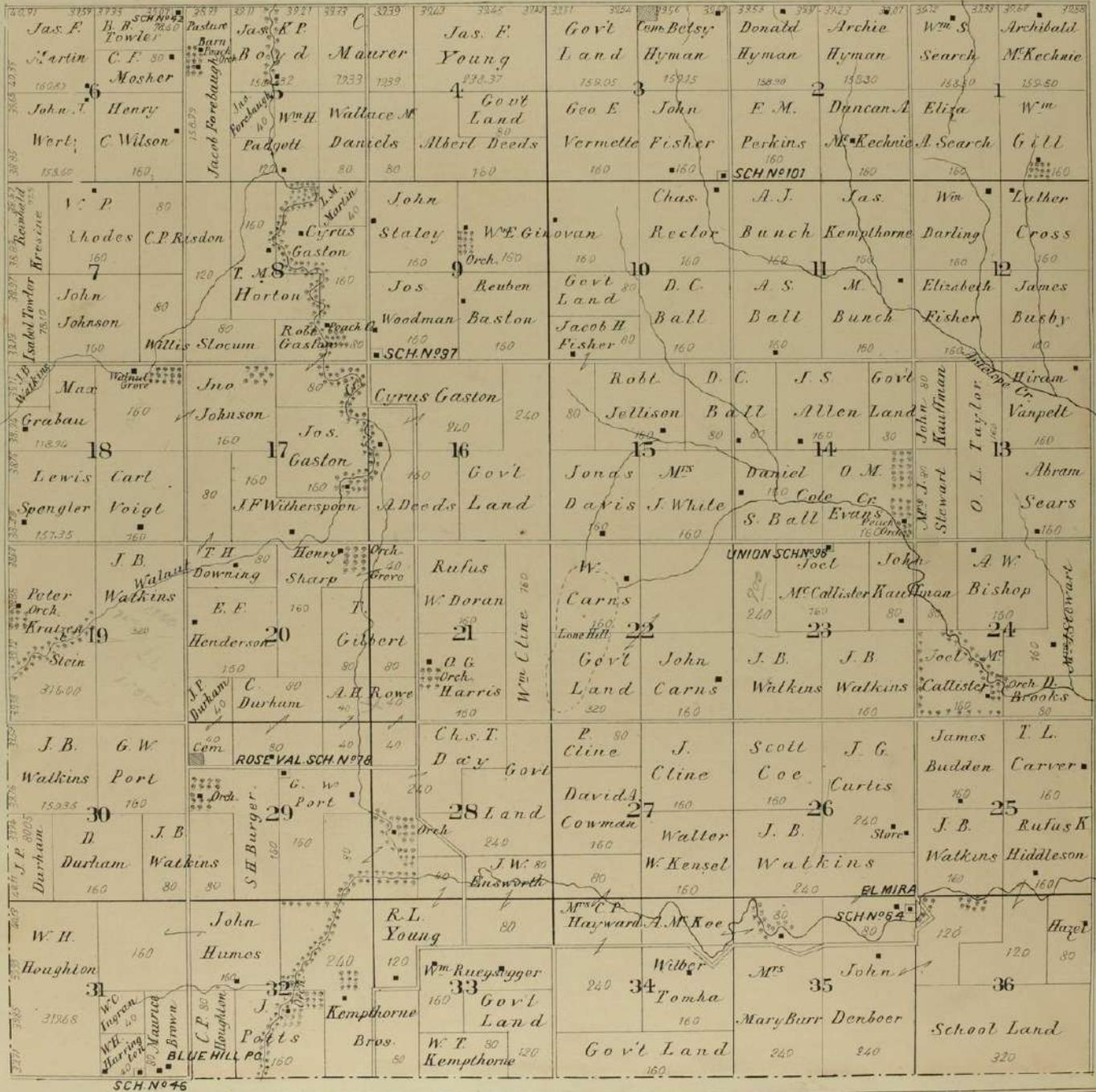




MITCHELL COUNTY ATLAS

HAYES

Township 8 South Range 9 West of 6th Principal Meridian  
Scale 2 Inches to a Mile.



31 230

SCH N° 46

SCH N° 54

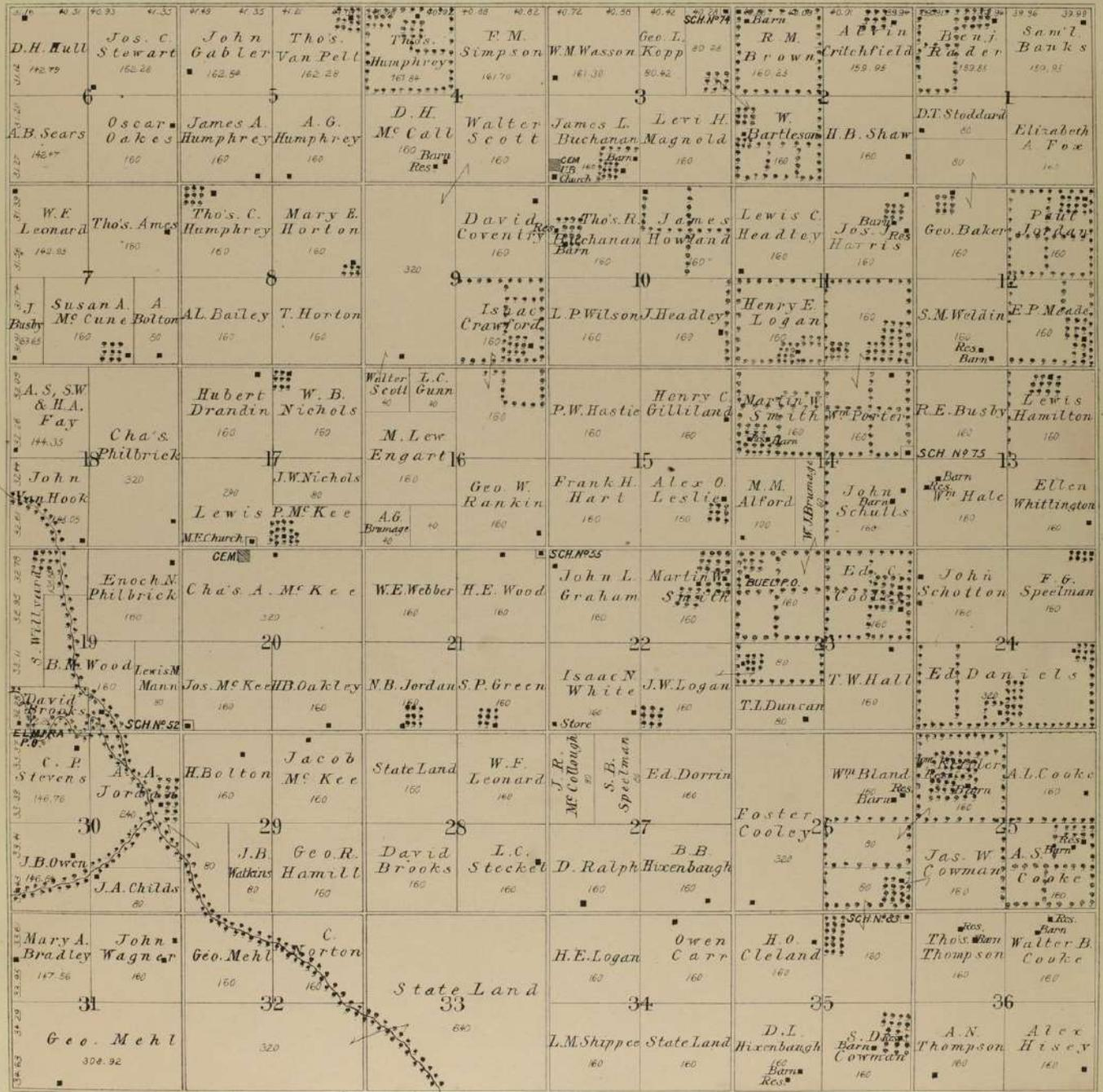
SCH N° 97

UNION SCH N° 98

MITCHELL COUNTY ATLAS

CENTER


Township 8 South Range 8 West of 6th Principal Meridian  
Scale 2 Inches to a Mile.



MITCHELL COUNTY ATLAS

BLOOMFIELD

Township 8 South Range 7 West of 6th Principal Meridian  
Scale 2 Inches to a Mile.

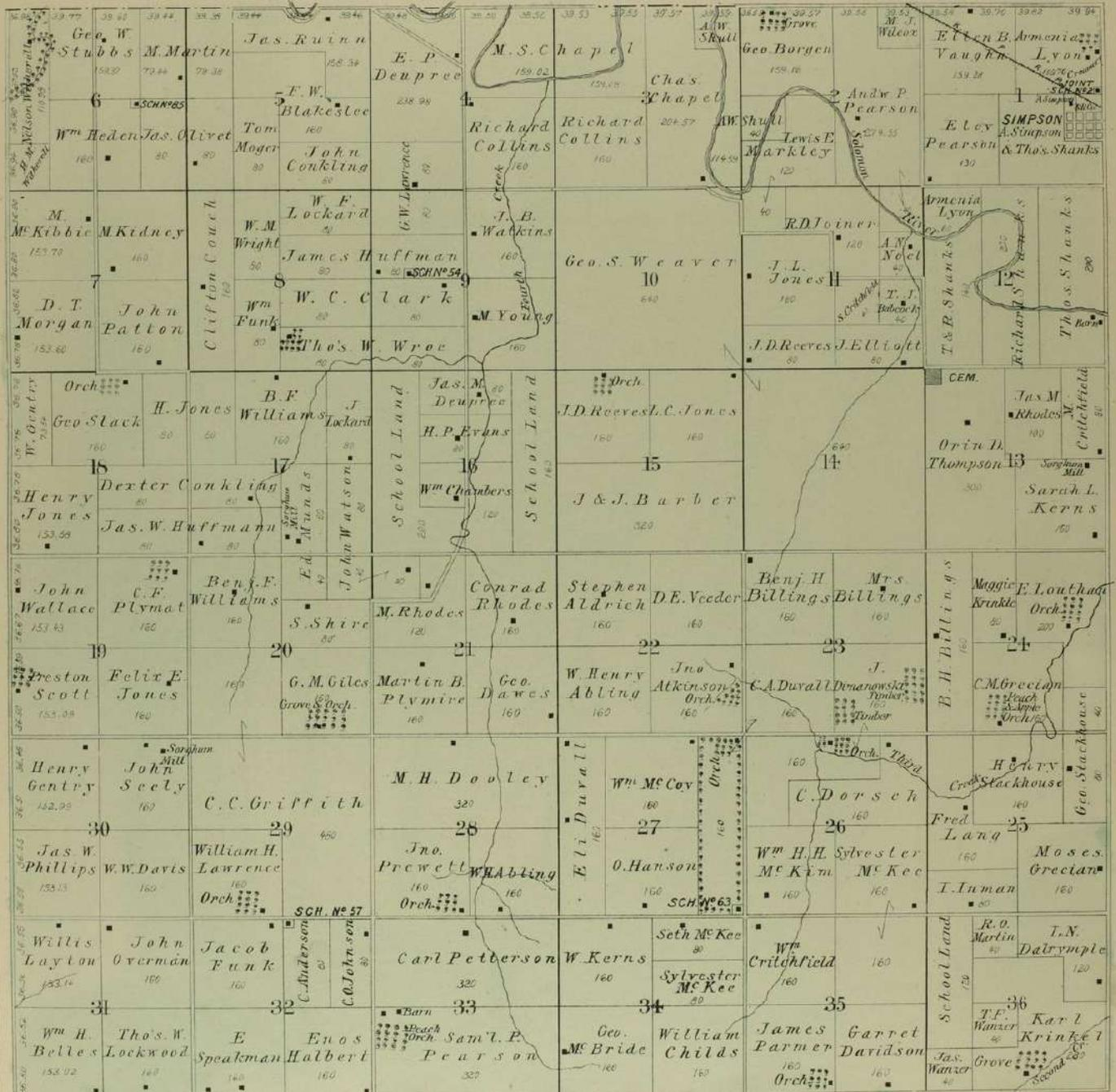




# MITCHELL COUNTY ATLAS

## LOGAN

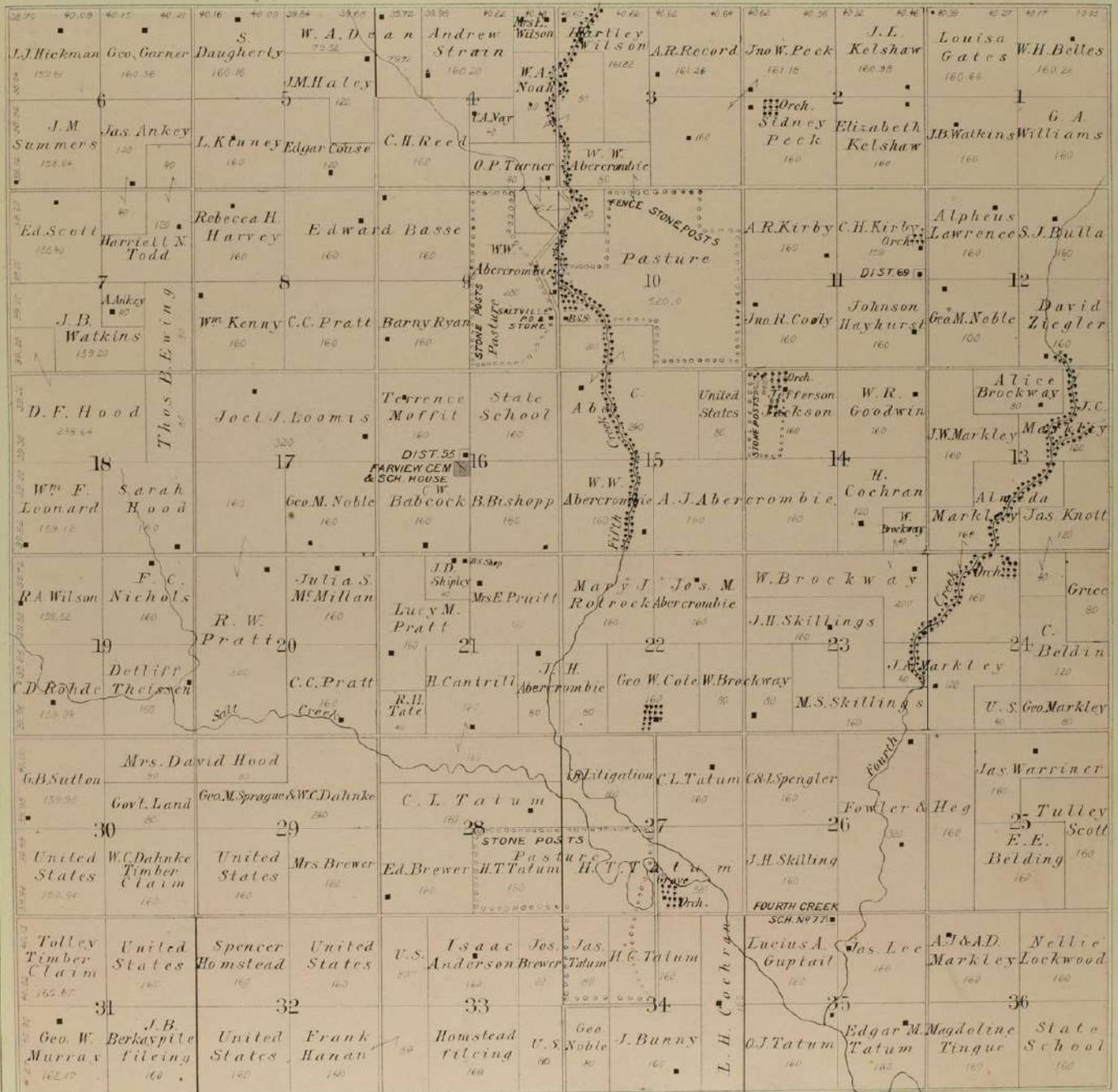
Township 8 South Range 6 West of 6th Principal Meridian  
Scale 2 Inches to a Mile.





# MITCHELL COUNTY ATLAS SALT CREEK

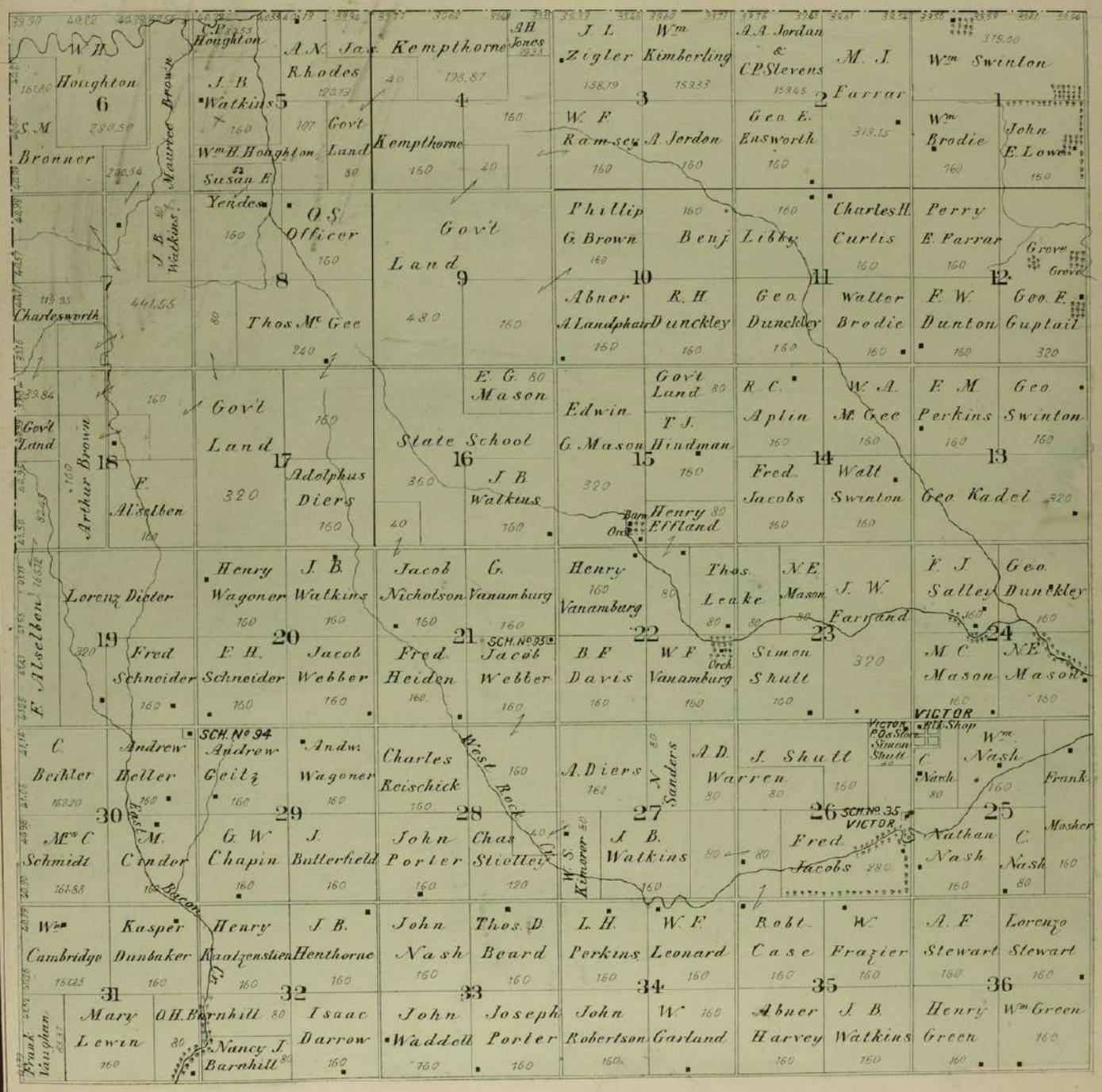
Township 9 South Range 7 West of 6th Principal Meridian  
Scale 2 Inches to a Mile.





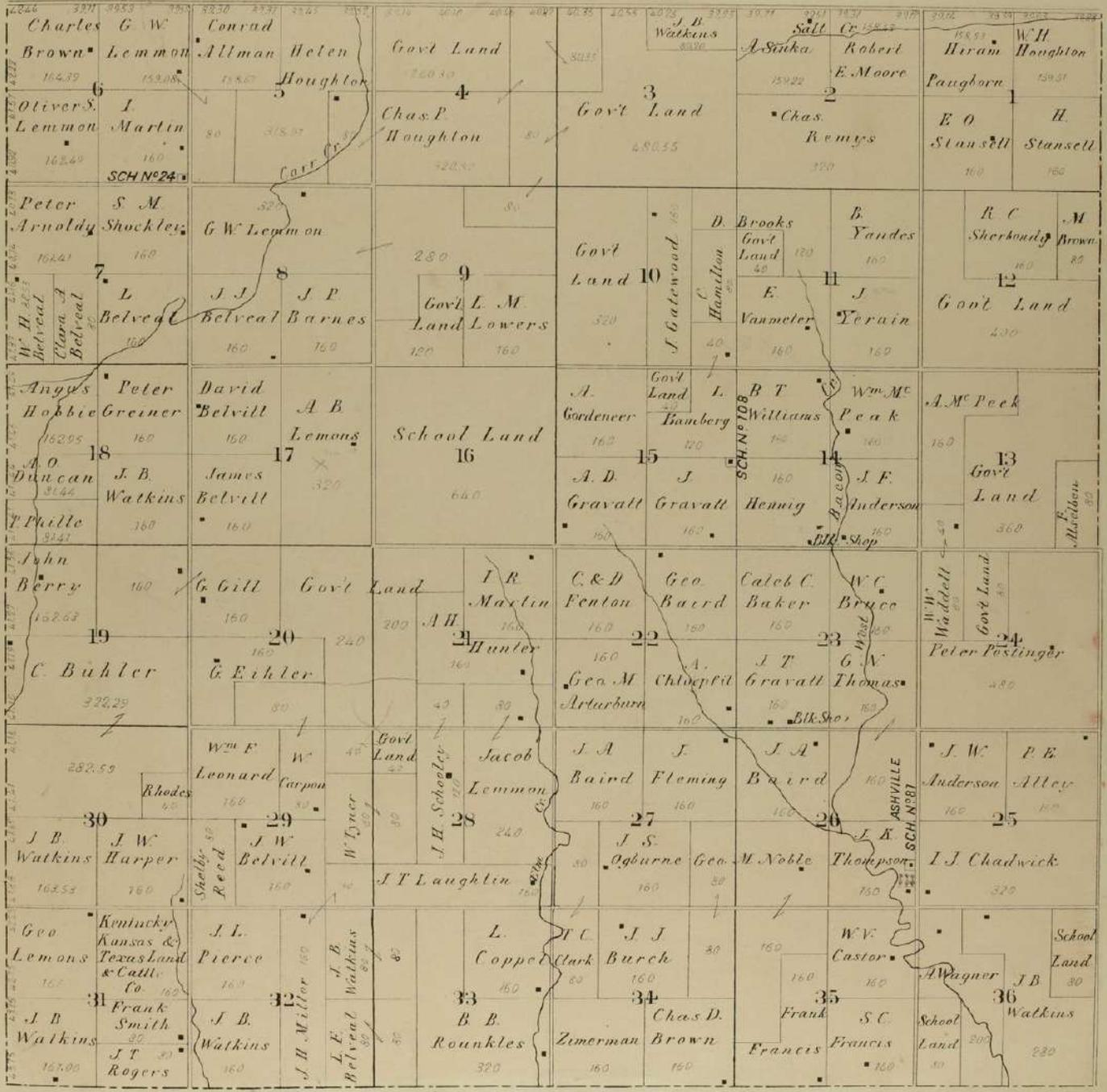
# MITCHELL COUNTY ATLAS BLUE HILLS

Township 9 South Range 9, West of 6th Principal Meridian  
Scale 2 Inches to a Mile.



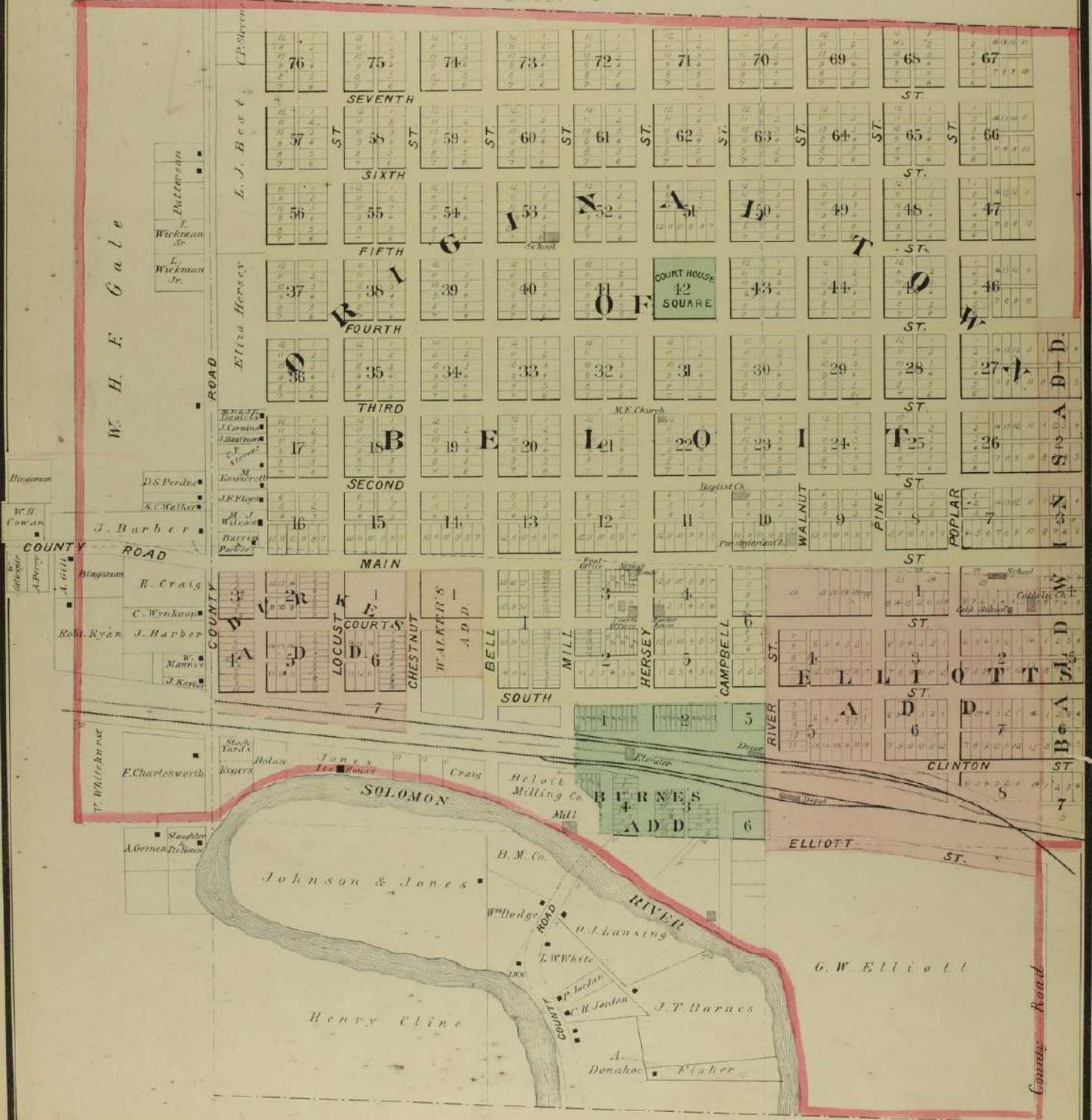
# MITCHELL COUNTY ATLAS CUSTER

Township 9 South Range 10 West of 6th Principal Meridian  
Scale 2 Inches to a Mile.



CITY OF  
**BELOIT**

BELOIT TOWNSHIP



W. H. F. Gale

Wickman Sr.  
Wickman Jr.

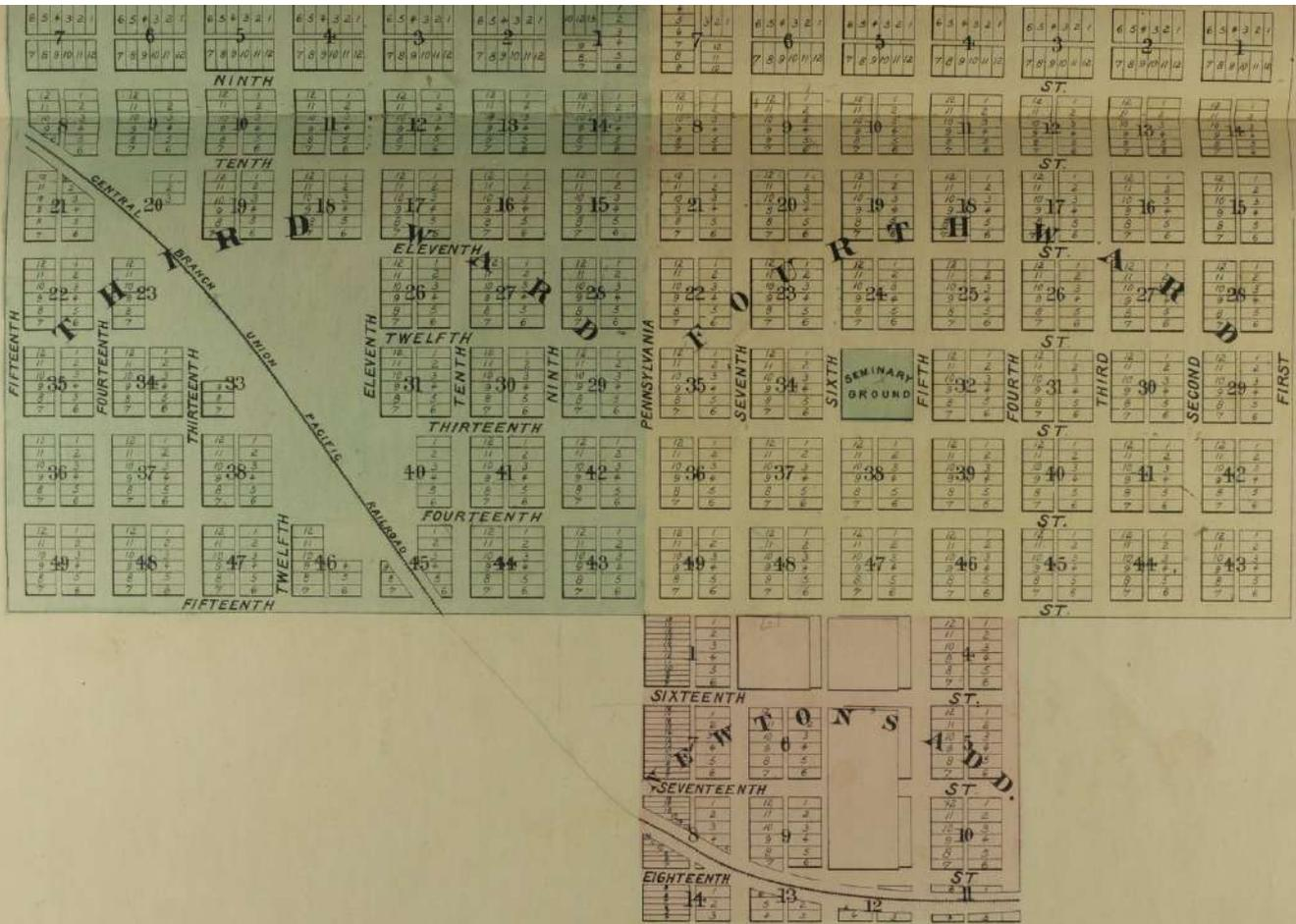
L. J. Best  
E. J. Hersey

COUNTY ROAD

COUNTY ROAD

County Road

76	75	74	73	72	71	70	69	68	67
57	58	59	60	61	62	63	64	65	66
56	55	54	53	52	51	50	49	48	47
37	38	39	40	41	42	43	44	45	46
36	35	34	33	32	31	30	29	28	27
17	18	19	20	21	22	23	24	25	26
16	15	14	13	12	11	10	9	8	7
4	5	6	7	8	9	10	11	12	13
14	15	16	17	18	19	20	21	22	23
24	25	26	27	28	29	30	31	32	33
34	35	36	37	38	39	40	41	42	43
44	45	46	47	48	49	50	51	52	53
54	55	56	57	58	59	60	61	62	63
64	65	66	67	68	69	70	71	72	73
74	75	76	77	78	79	80	81	82	83





# CAWKER CITY

CAWKER TOWNSHIP.

FIRST										ST.									
12 1	11 2	10 3	9 4	8 5	7 6	6 7	5 8	4 9	3 10	12 1	11 2	10 3	9 4	8 5	7 6	6 7	5 8	4 9	3 10
12 1	11 2	10 3	9 4	8 5	7 6	6 7	5 8	4 9	3 10	12 1	11 2	10 3	9 4	8 5	7 6	6 7	5 8	4 9	3 10
SECOND										ST.									
12 1	11 2	10 3	9 4	8 5	7 6	6 7	5 8	4 9	3 10	12 1	11 2	10 3	9 4	8 5	7 6	6 7	5 8	4 9	3 10
12 1	11 2	10 3	9 4	8 5	7 6	6 7	5 8	4 9	3 10	12 1	11 2	10 3	9 4	8 5	7 6	6 7	5 8	4 9	3 10
THIRD										ST.									
12 1	11 2	10 3	9 4	8 5	7 6	6 7	5 8	4 9	3 10	12 1	11 2	10 3	9 4	8 5	7 6	6 7	5 8	4 9	3 10
12 1	11 2	10 3	9 4	8 5	7 6	6 7	5 8	4 9	3 10	12 1	11 2	10 3	9 4	8 5	7 6	6 7	5 8	4 9	3 10
FOURTH										ST.									
12 1	11 2	10 3	9 4	8 5	7 6	6 7	5 8	4 9	3 10	12 1	11 2	10 3	9 4	8 5	7 6	6 7	5 8	4 9	3 10
12 1	11 2	10 3	9 4	8 5	7 6	6 7	5 8	4 9	3 10	12 1	11 2	10 3	9 4	8 5	7 6	6 7	5 8	4 9	3 10
FIFTH										ST.									
12 1	11 2	10 3	9 4	8 5	7 6	6 7	5 8	4 9	3 10	12 1	11 2	10 3	9 4	8 5	7 6	6 7	5 8	4 9	3 10
12 1	11 2	10 3	9 4	8 5	7 6	6 7	5 8	4 9	3 10	12 1	11 2	10 3	9 4	8 5	7 6	6 7	5 8	4 9	3 10
SIXTH										ST.									
12 1	11 2	10 3	9 4	8 5	7 6	6 7	5 8	4 9	3 10	12 1	11 2	10 3	9 4	8 5	7 6	6 7	5 8	4 9	3 10
12 1	11 2	10 3	9 4	8 5	7 6	6 7	5 8	4 9	3 10	12 1	11 2	10 3	9 4	8 5	7 6	6 7	5 8	4 9	3 10
SEVENTH										ST.									
12 1	11 2	10 3	9 4	8 5	7 6	6 7	5 8	4 9	3 10	12 1	11 2	10 3	9 4	8 5	7 6	6 7	5 8	4 9	3 10
12 1	11 2	10 3	9 4	8 5	7 6	6 7	5 8	4 9	3 10	12 1	11 2	10 3	9 4	8 5	7 6	6 7	5 8	4 9	3 10
WISCONSIN										ST.									
12 1	11 2	10 3	9 4	8 5	7 6	6 7	5 8	4 9	3 10	12 1	11 2	10 3	9 4	8 5	7 6	6 7	5 8	4 9	3 10
12 1	11 2	10 3	9 4	8 5	7 6	6 7	5 8	4 9	3 10	12 1	11 2	10 3	9 4	8 5	7 6	6 7	5 8	4 9	3 10
NINTH										ST.									
12 1	11 2	10 3	9 4	8 5	7 6	6 7	5 8	4 9	3 10	12 1	11 2	10 3	9 4	8 5	7 6	6 7	5 8	4 9	3 10
12 1	11 2	10 3	9 4	8 5	7 6	6 7	5 8	4 9	3 10	12 1	11 2	10 3	9 4	8 5	7 6	6 7	5 8	4 9	3 10
TENTH										ST.									
12 1	11 2	10 3	9 4	8 5	7 6	6 7	5 8	4 9	3 10	12 1	11 2	10 3	9 4	8 5	7 6	6 7	5 8	4 9	3 10
12 1	11 2	10 3	9 4	8 5	7 6	6 7	5 8	4 9	3 10	12 1	11 2	10 3	9 4	8 5	7 6	6 7	5 8	4 9	3 10

AVE.

AVE.

AVE.

AVE.

AVE.

AVE.

AVE.

AVE.

AVE.

AVE.

AVE.

AVE.

AVE.

AVE.

AVE.

AVE.

AVE.

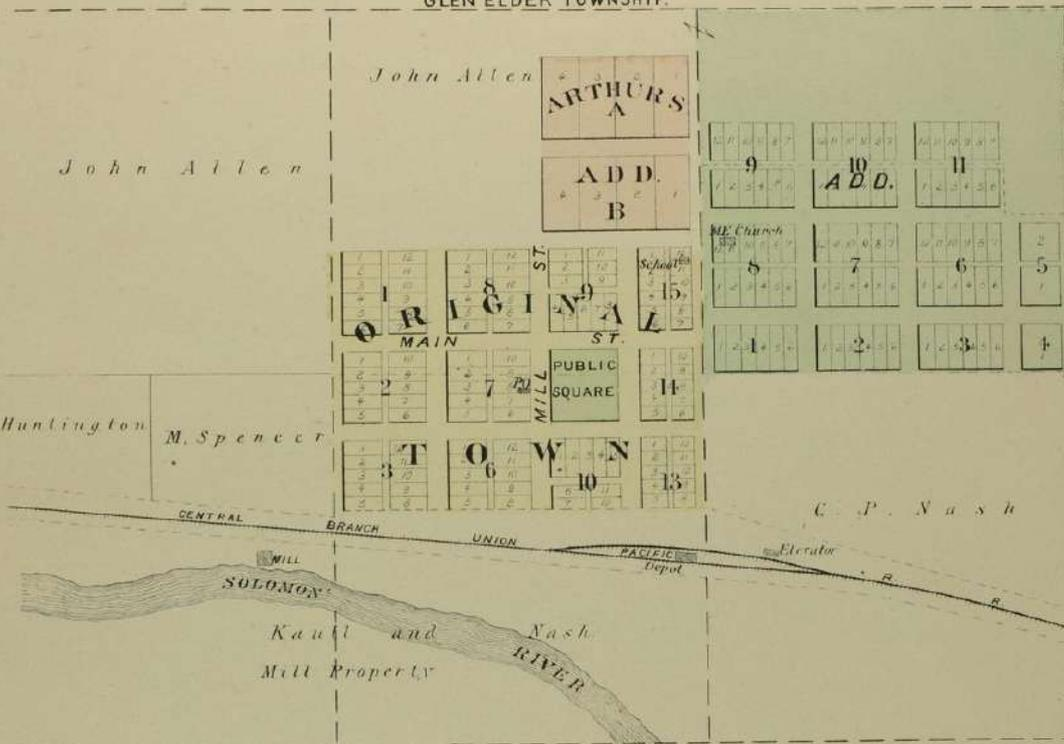
CENTRAL PARK

PUBLIC SQUARE

GENT

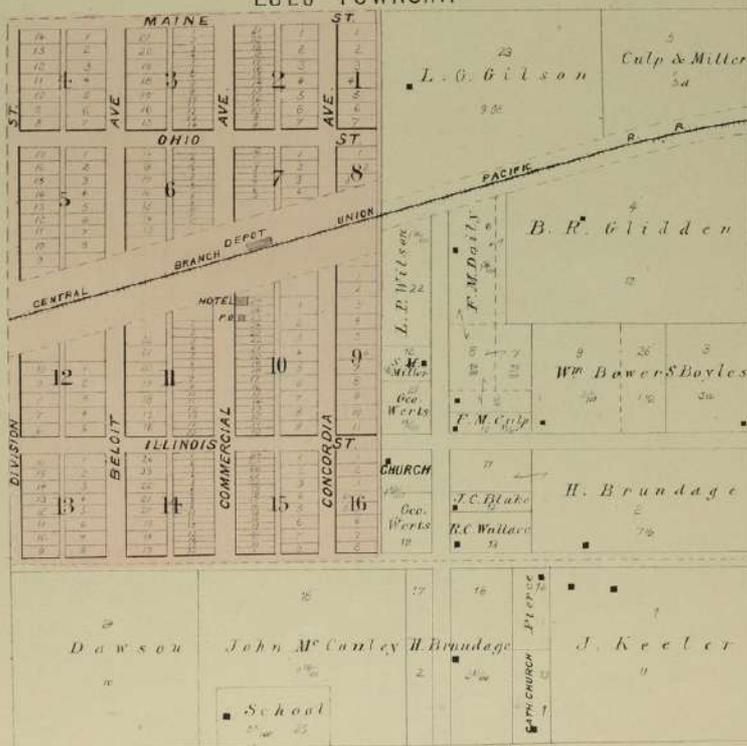
# GLEN ELDER

GLEN ELDER TOWNSHIP.



# SCOTTSVILLE

LULU TOWNSHIP

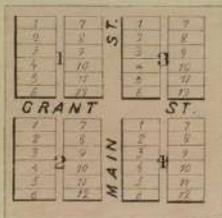




**ASHERVILLE**  
 Fee's Subdivision  
 PART OF THE N.W. 1/4 OF SEC. 34.  
 T. 7. R. 6.



**VICTOR**  
 BLUE HILLS TOWNSHIP



**SIMPSON**  
 LOGAN TOWNSHIP

